

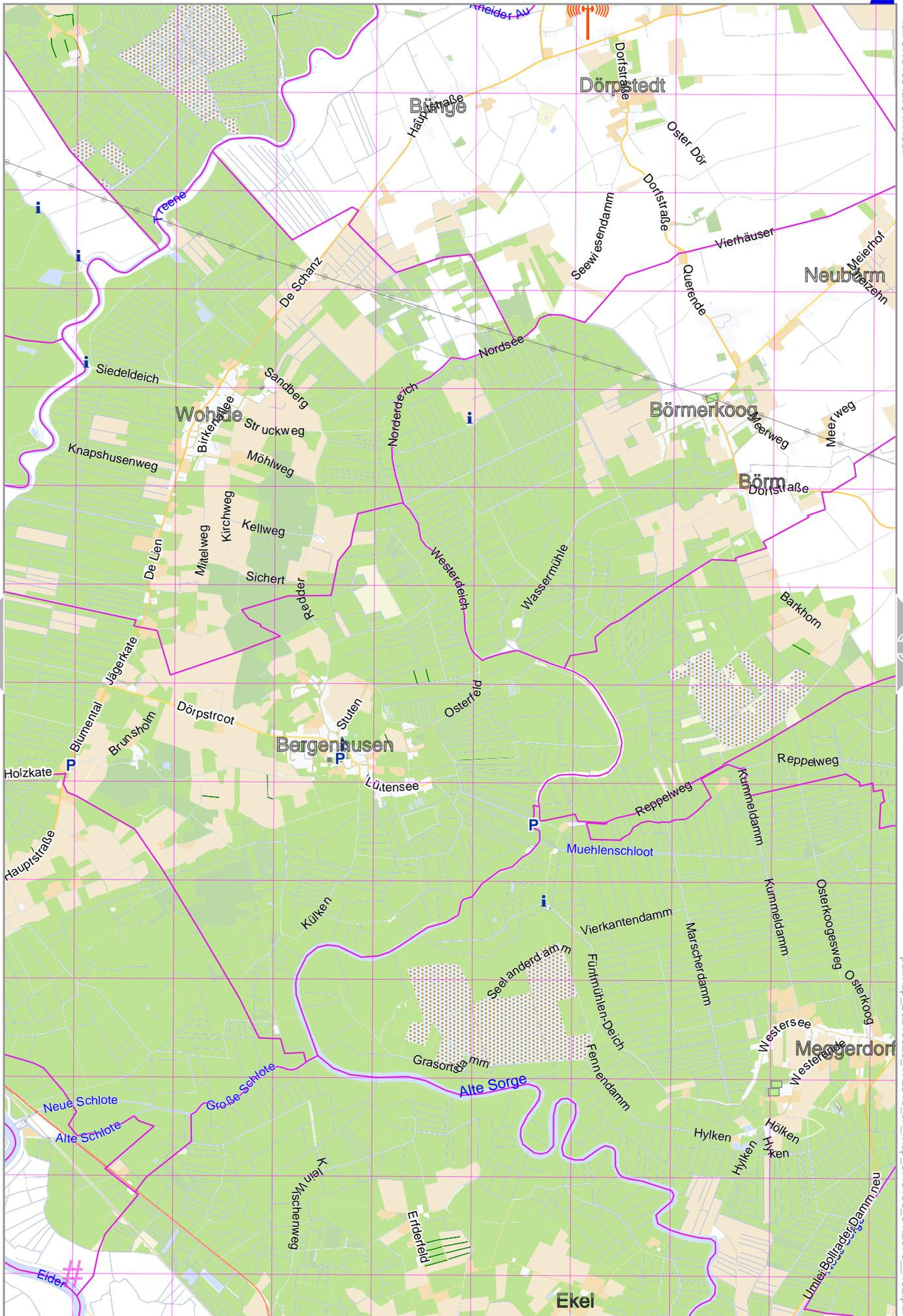
Map data © OpenStreetMap contributors

lon 9.27381 lat 54.44337

lon 9.13587 lat 54.32343 [nom. scale = 1 / 50000]

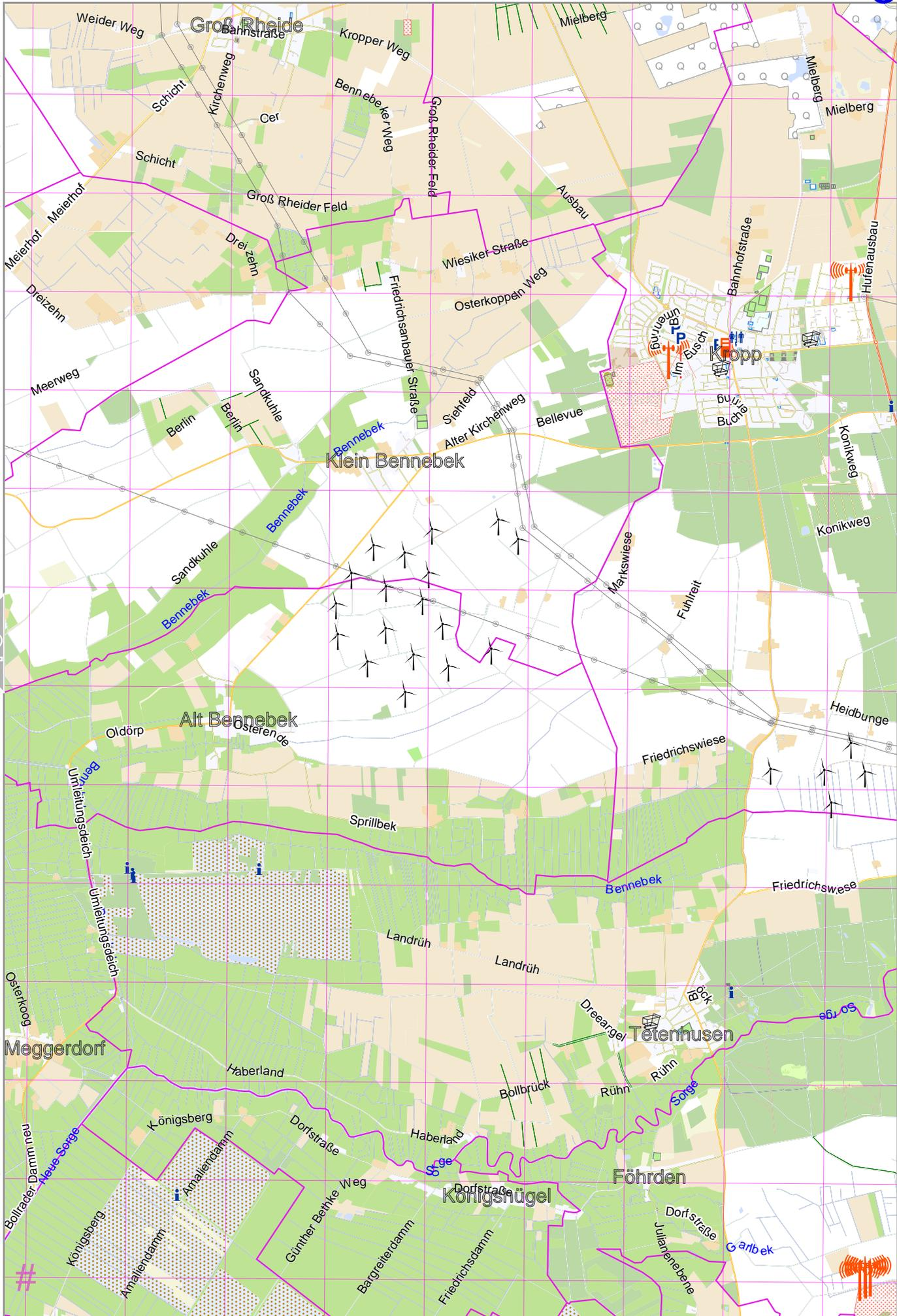
pdfmap_20240925_172915_sh_Map_9.46155_54.2079_432.pdf

UTM: 32 U easting 509.00 km northing 6020.00 km
UTM-Grid-width = 1000m



Map data © OpenStreetMap contributors

lon 9.53435 lat 54.44337



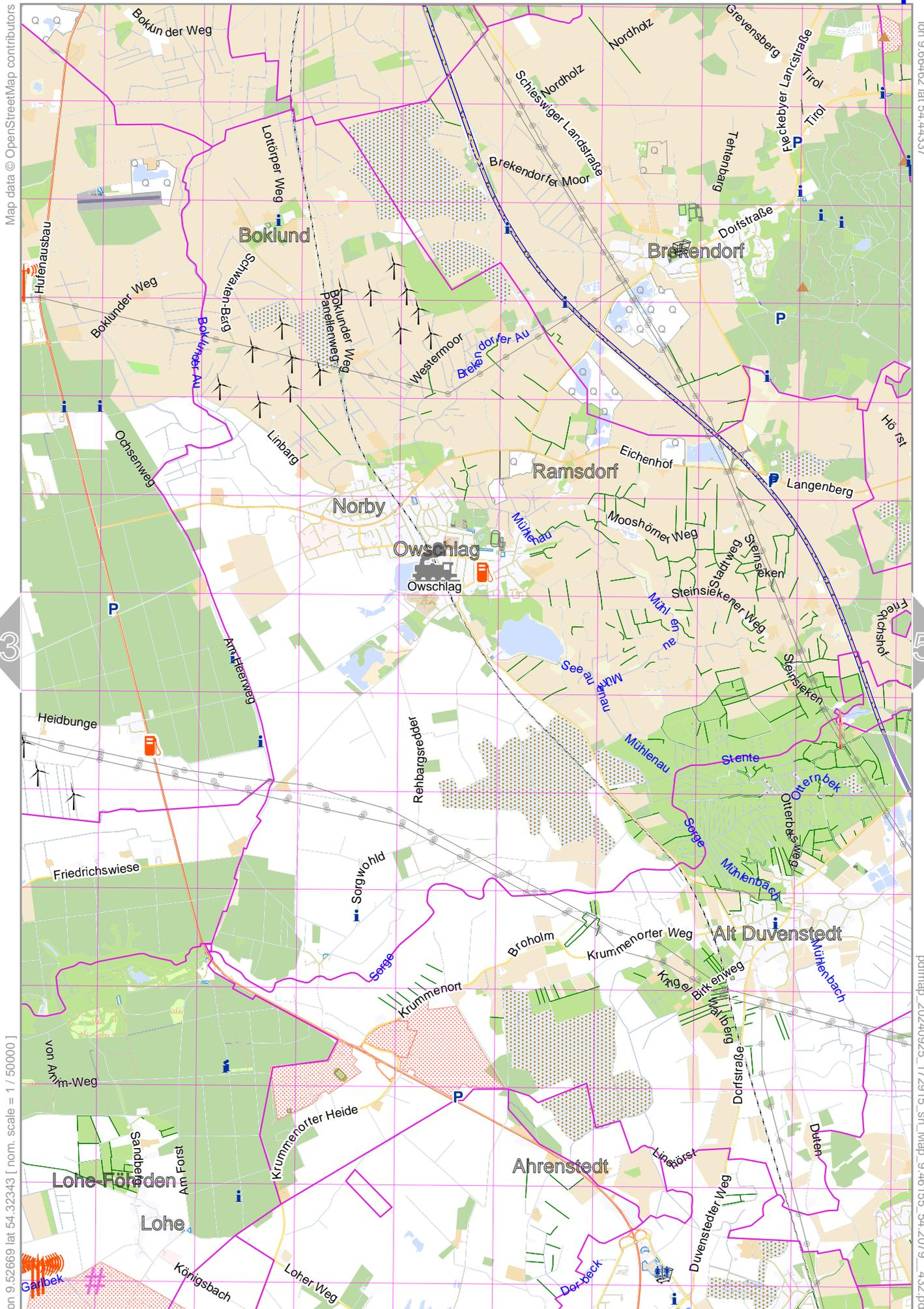
2

4

lon 9.39642 lat 54.32343 [nom. scale = 1 / 50000]

pdfmap_20240925_172915_sh_Map_9.46155_54.2079_432.pdf

UTM: 32 U easting 526.00 km northing 6020.00 km
UTM-Grid-width = 1000m



Map data © OpenStreetMap contributors

lon 9.66462 lat 54.44337

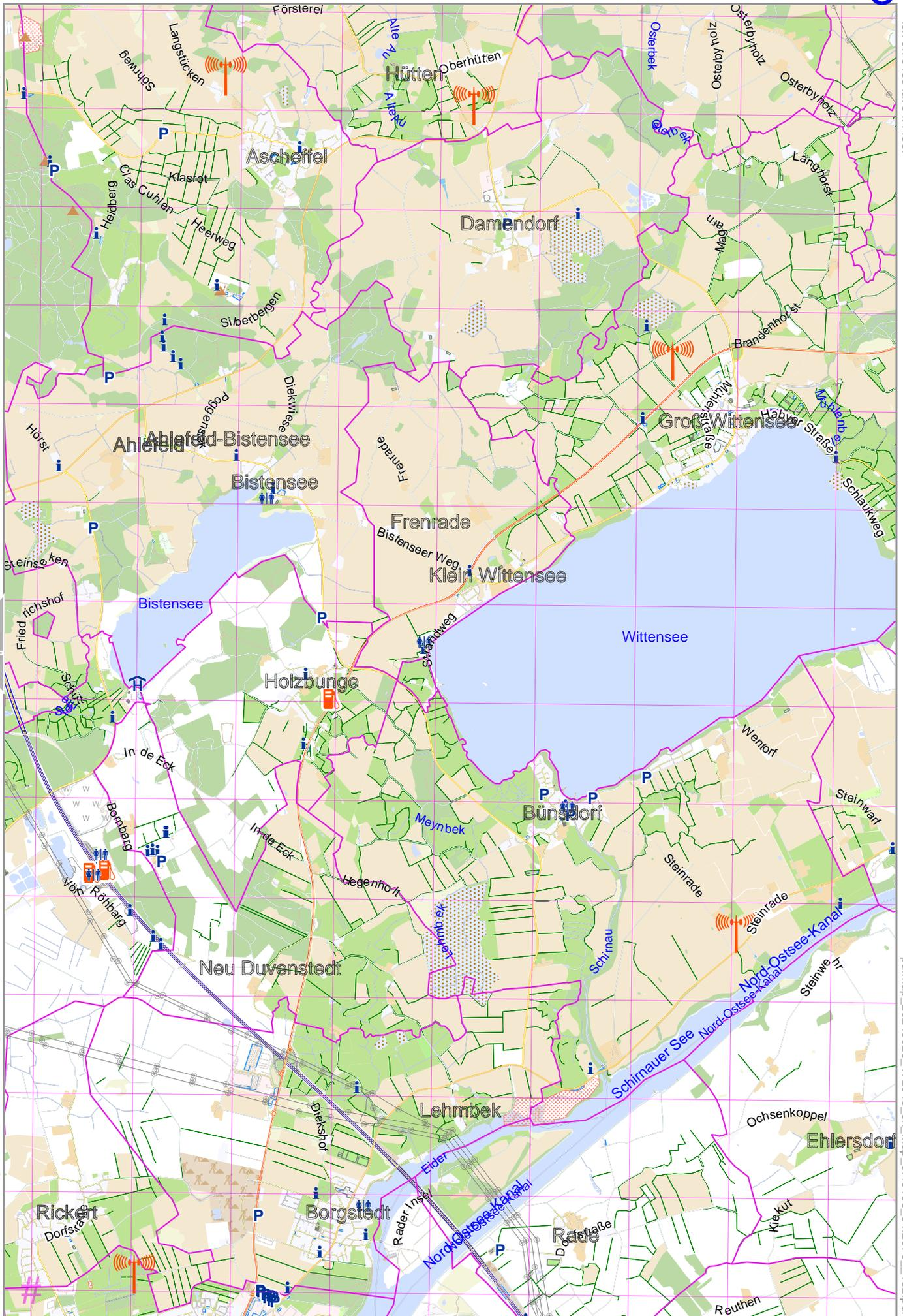
lon 9.52869 lat 54.32343 [nom. scale = 1 / 50000]

pdfmap_20240925_172915_sh_Map_9.46155_54.2079_432.pdf

UTM: 32 U easting 535.00 km northing 6020.00 km
UTM-Grid-width = 1000m

Map data © OpenStreetMap contributors

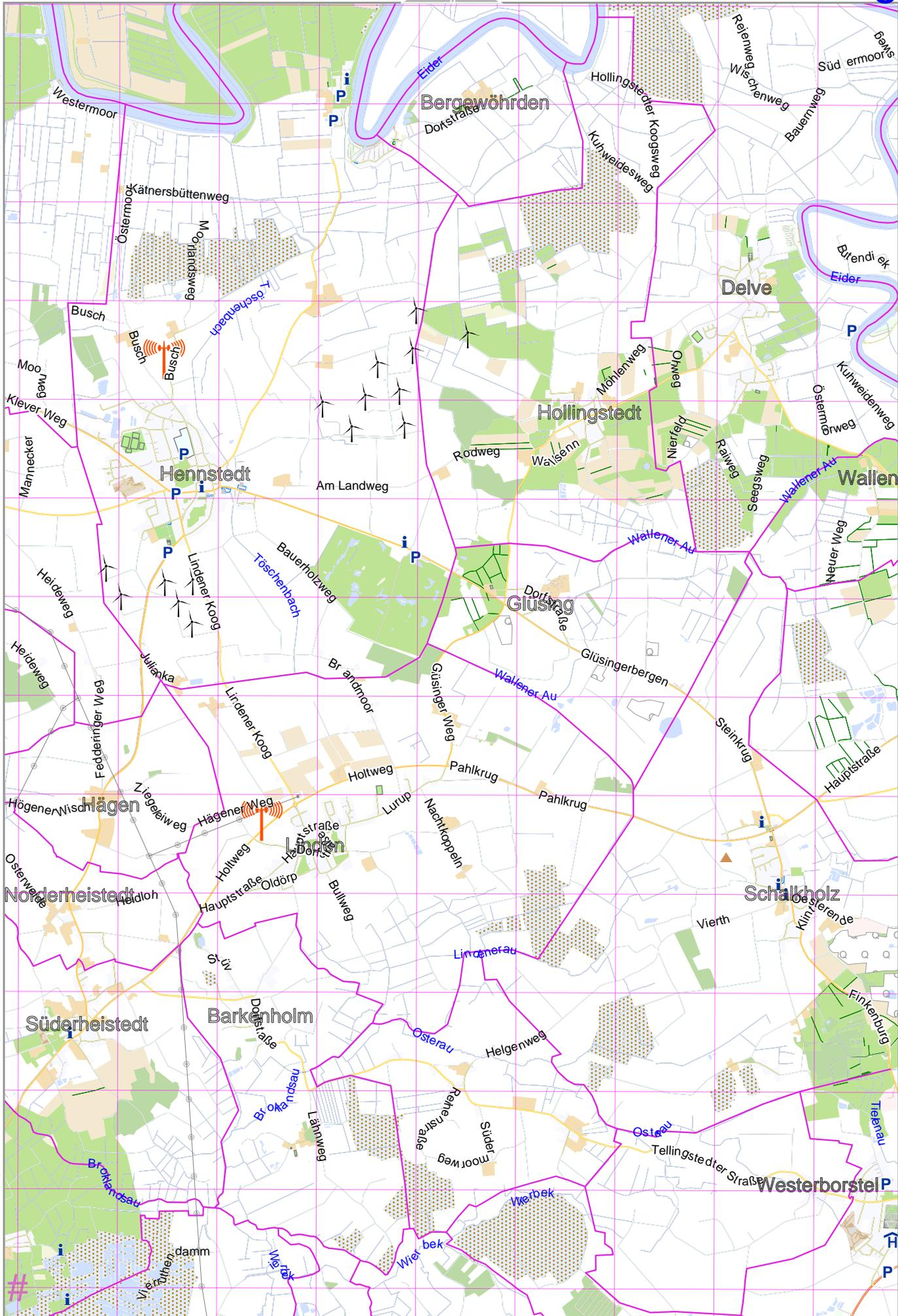
lon 9.79489 lat 54.44337



lon 9.65696 lat 54.32343 [nom. scale = 1 / 50000]

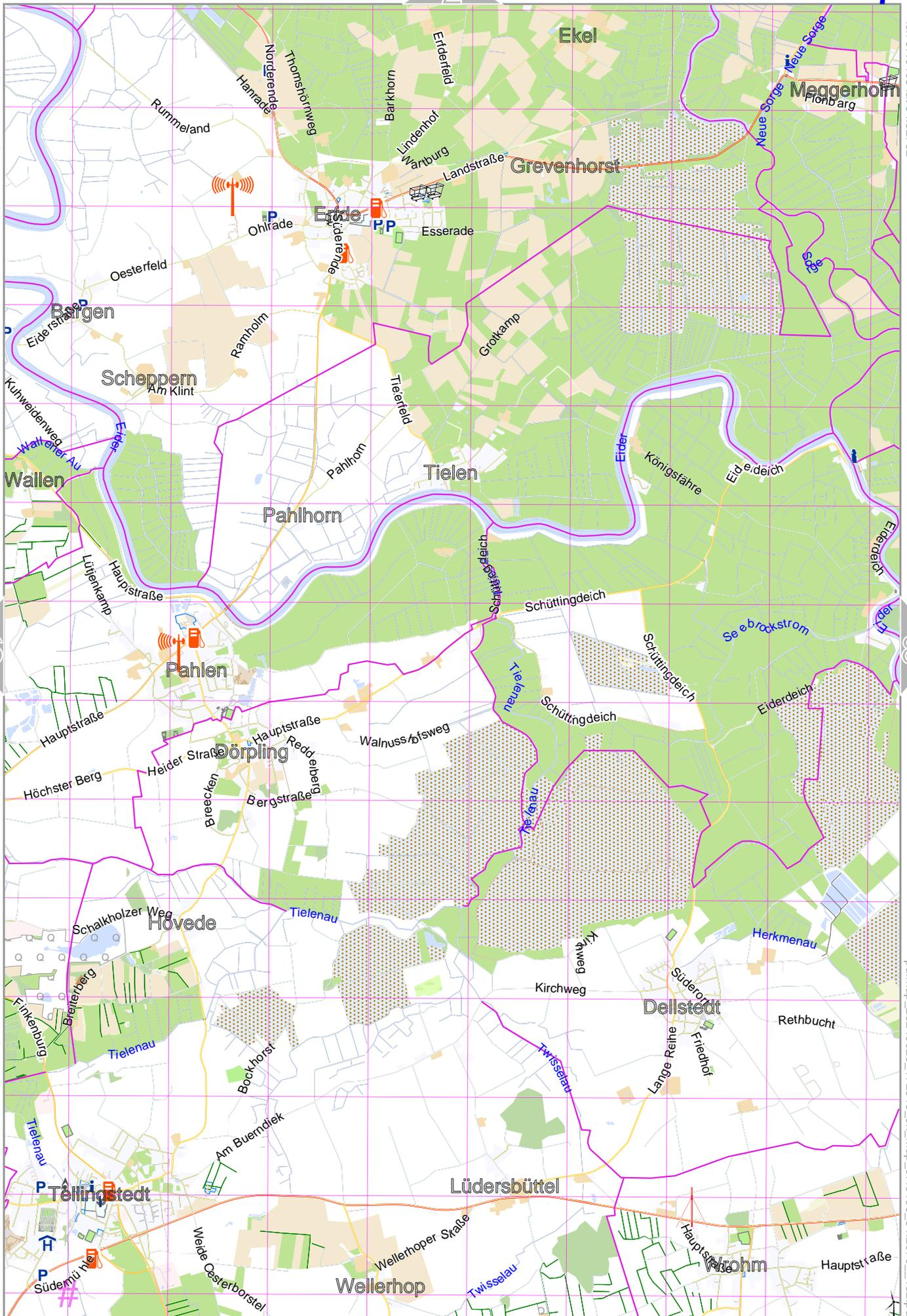
pdfmap_20240925_172915_sh_Map_9.46155_54.2079_432.pdf

UTM: 32 U easting 543.00 km northing 6020.00 km
UTM-Grid-width = 1000m



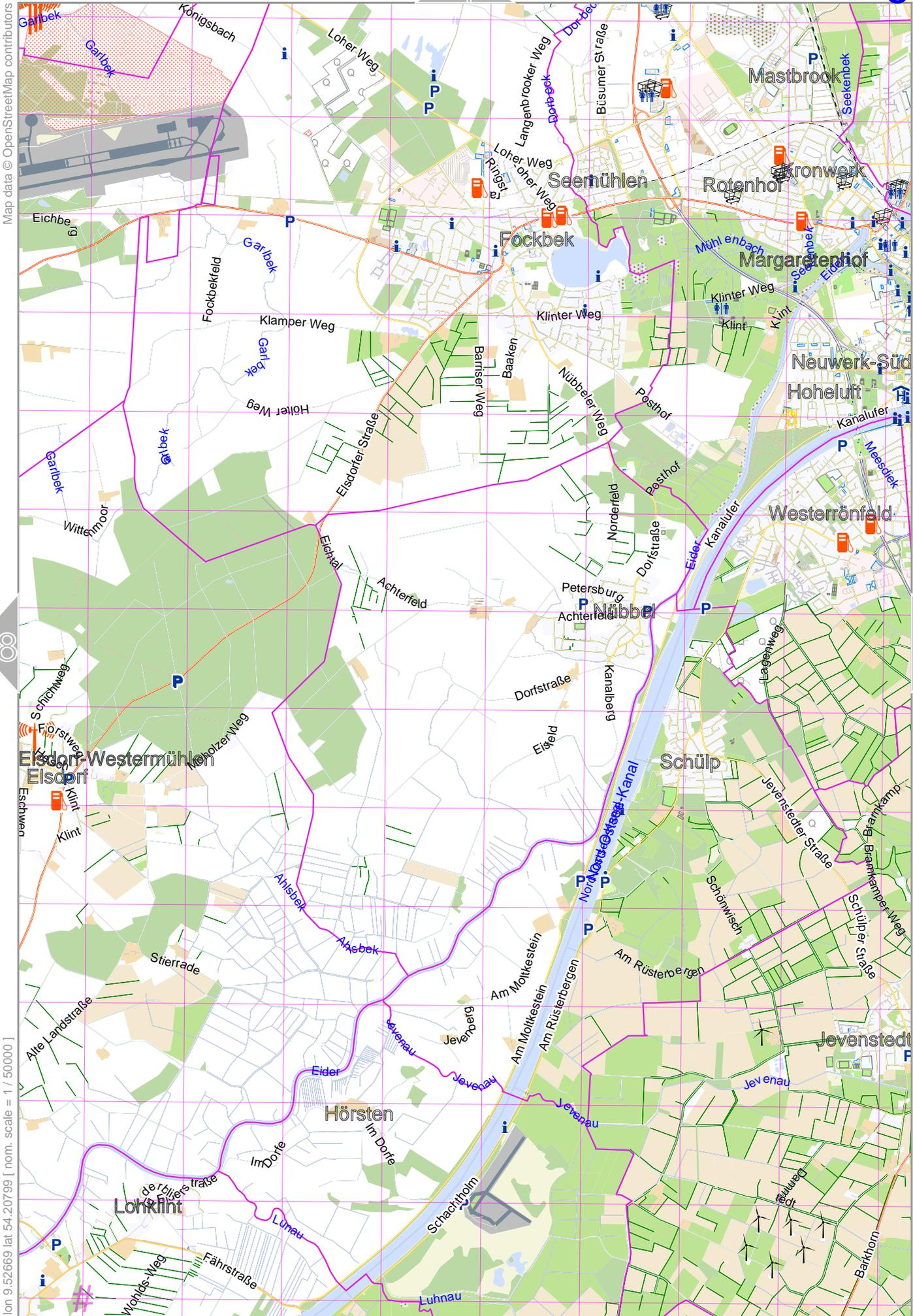
Map data © OpenStreetMap contributors

lon 9.40408 lat 54.32792



lon 9.26615 lat 54.20799 | nom. scale = 1 / 50000

pdfmap_20240925_172915_sh_Map_9.46155_54.2079_432.pdf



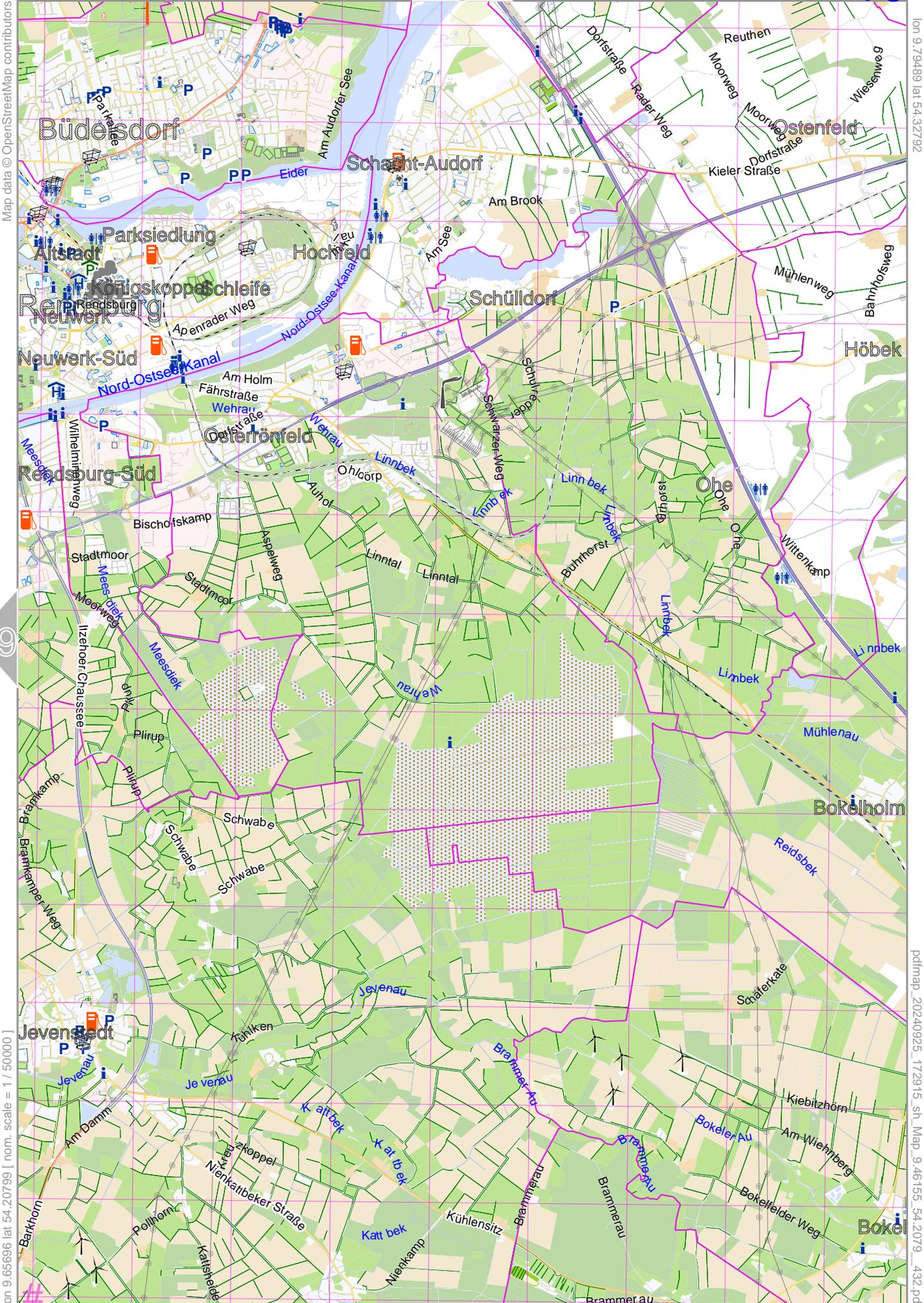
Map data © OpenStreetMap contributors

lon 9.66462 lat 54.32792

lon 9.52669 lat 54.20799 [nom. scale = 1 / 50000]

pdfmap_20240925_172915_sh_Map_9.46155_54.2079_432.pdf

UTM: 32 U easting 535.00 km northing 6007.00 km
UTM-Grid-width = 1000m



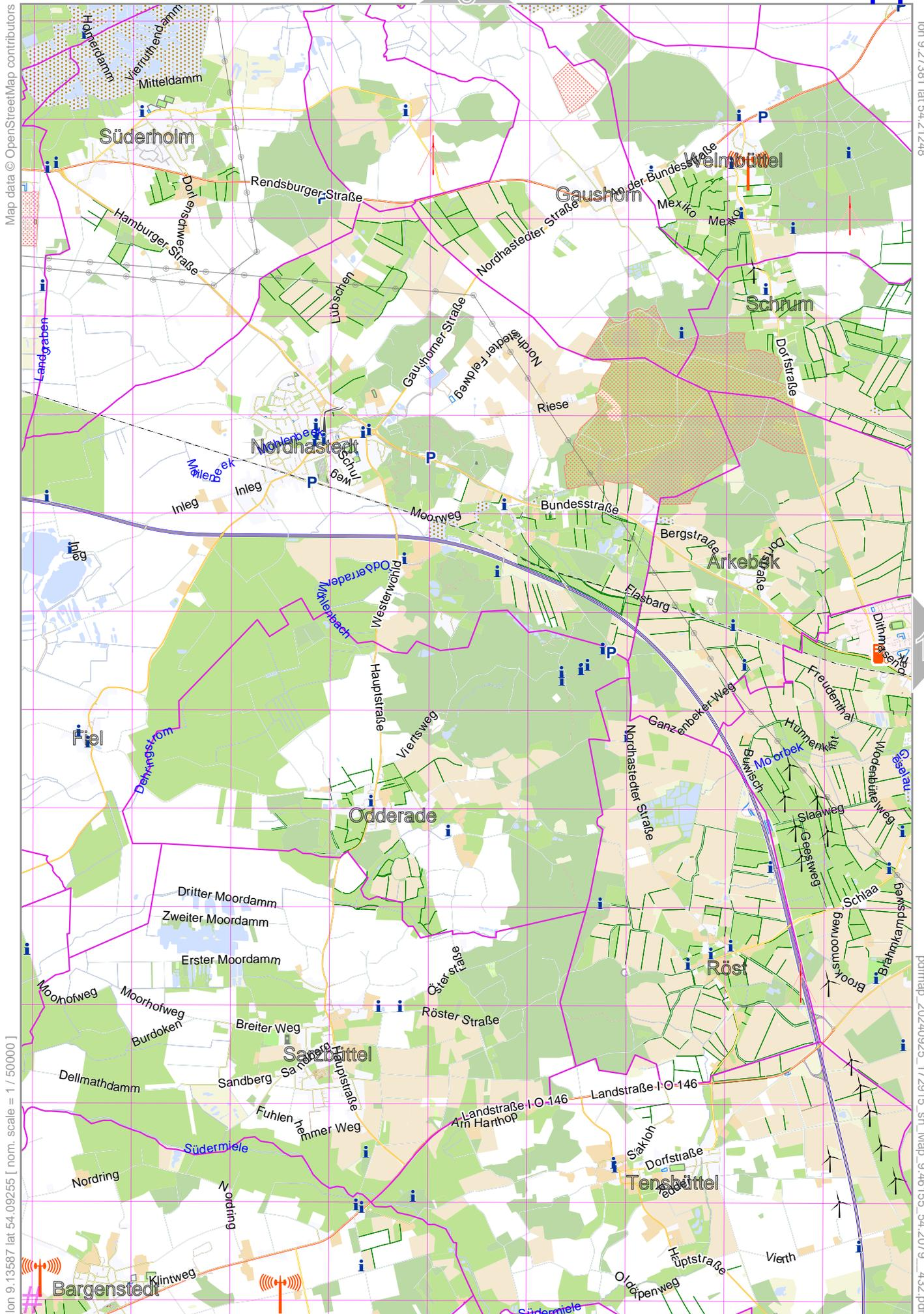
Map data © OpenStreetMap contributors

lon 9.79489 lat 54.32792

lon 9.65696 lat 54.20799 [nom. scale = 1 / 50000]

pdfmap_20240925_172915_sh_Map_9.46155_54.2079_432.pdf

UTM: 32 U easting 543.00 km northing 6007.00 km
UTM-Grid-width = 1000m



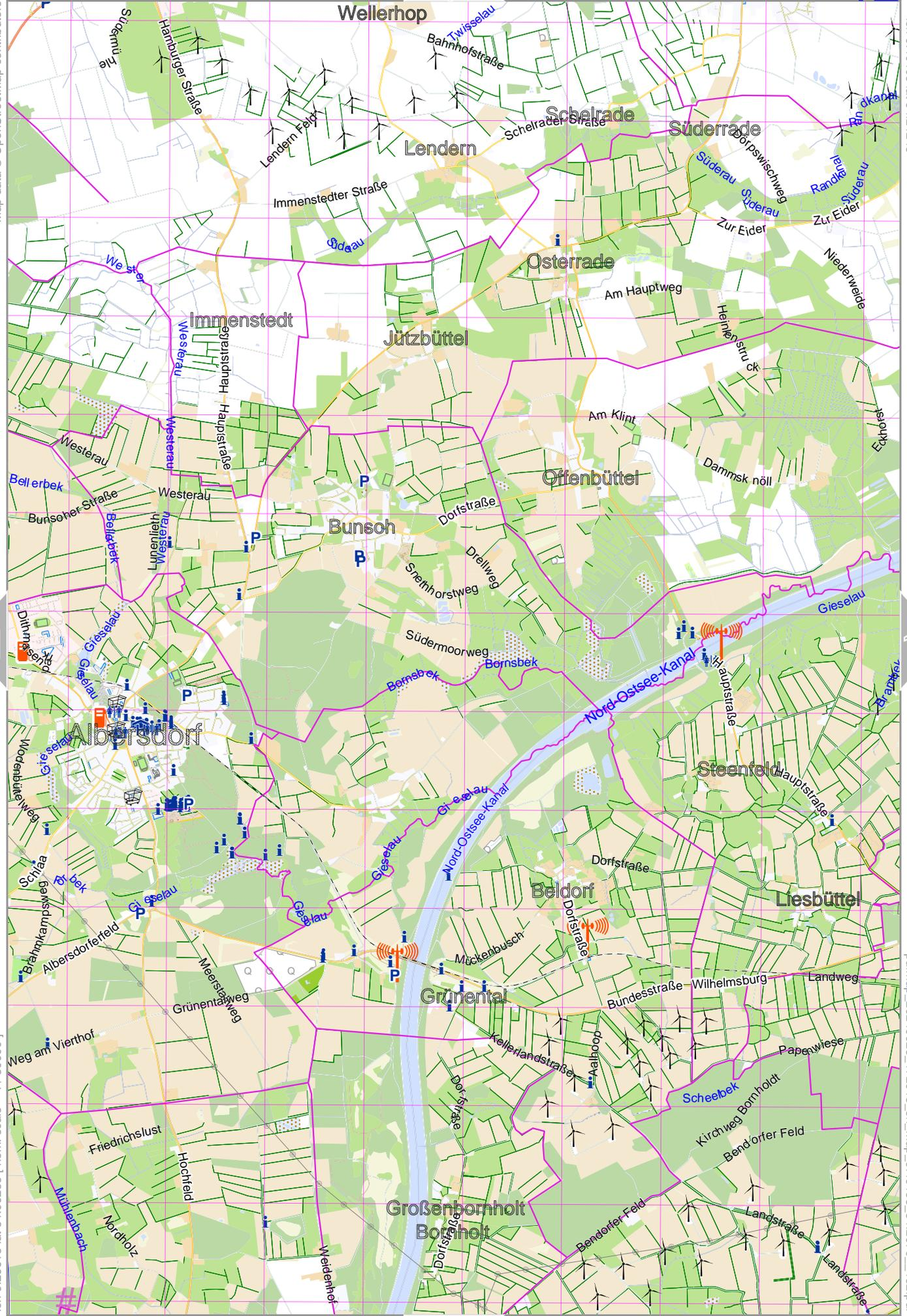
Map data © OpenStreetMap contributors

lon 9.27381 lat 54.21248

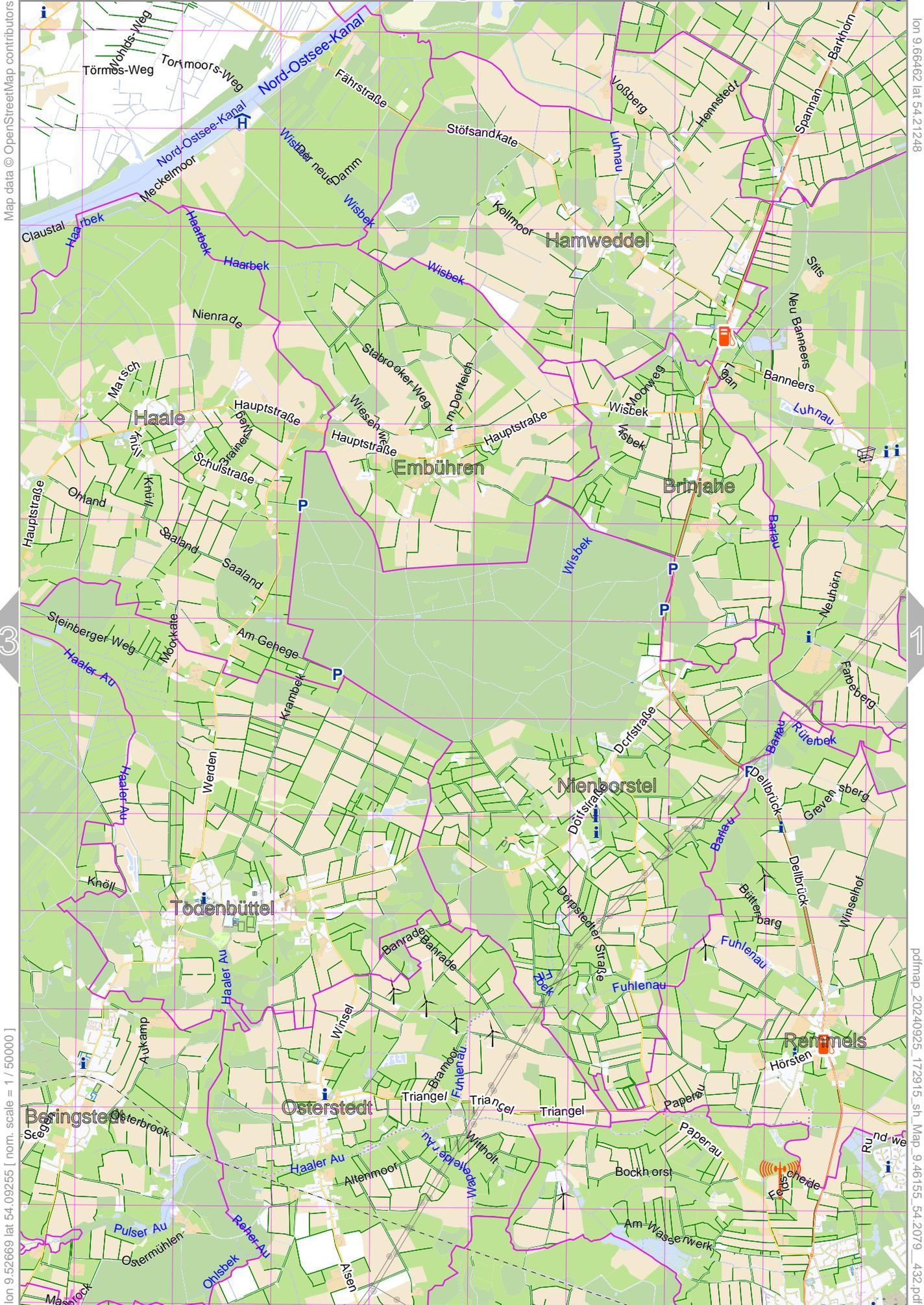
lon 9.13587 lat 54.09255 [nom. scale = 1 / 50000]

pdfmap_20240925_172915_sh_Map_9.46155_54.2079_432.pdf

UTM: 32 U easting 509.00 km northing 5994.00 km
UTM-Grid-width = 1000m







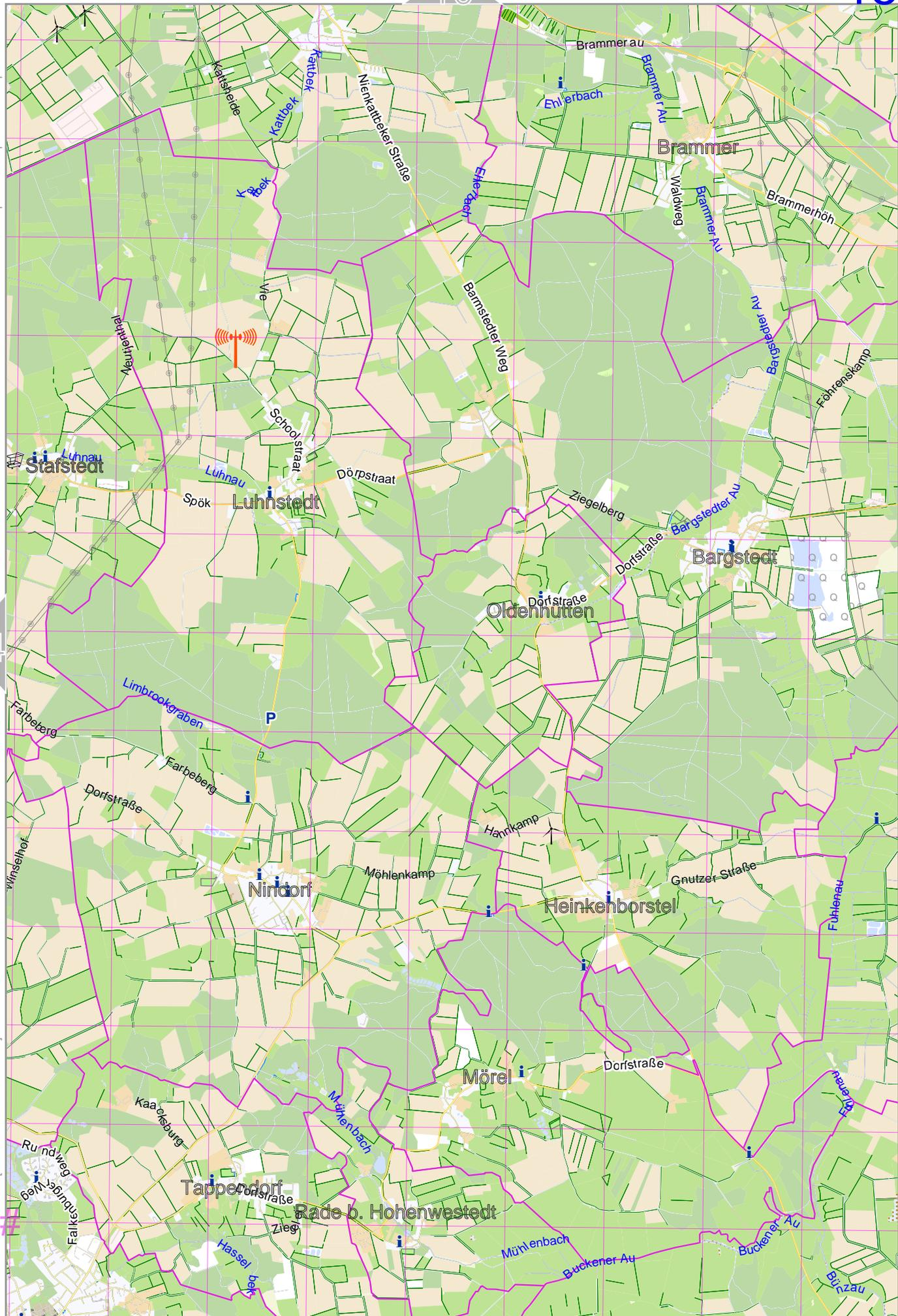
Map data © OpenStreetMap contributors

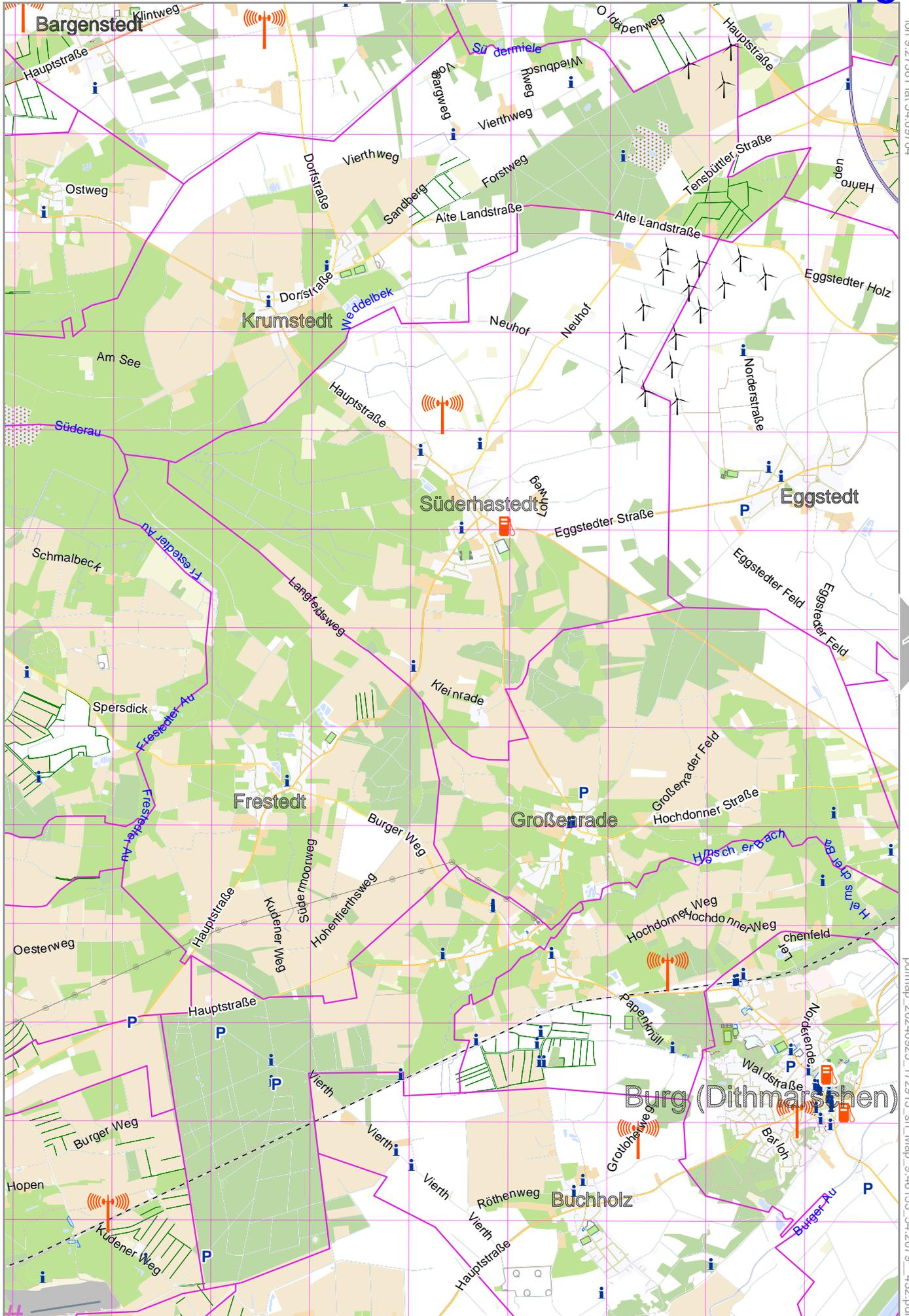
lon 9.66462 lat 54.21248

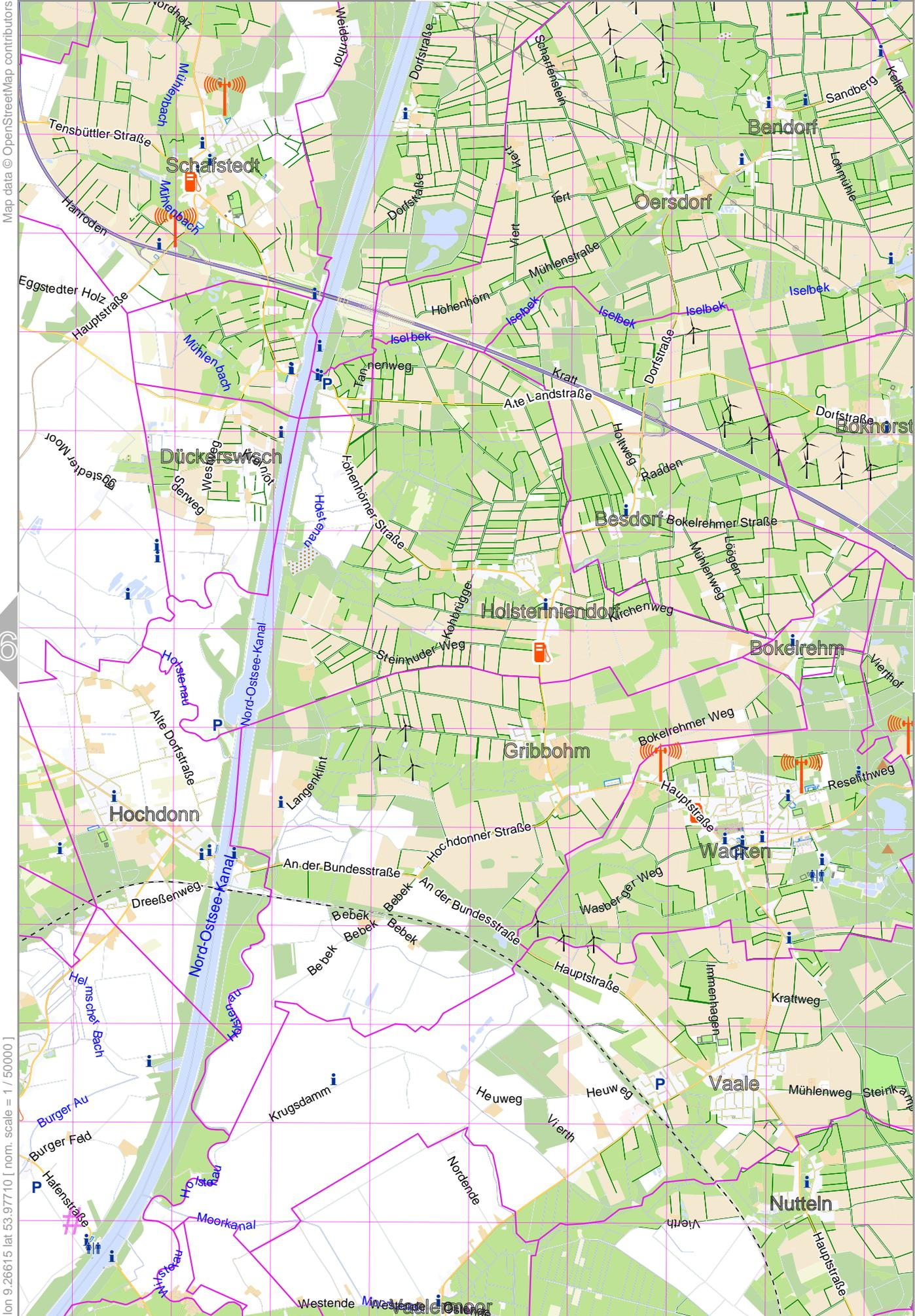
lon 9.52669 lat 54.09255 [nom. scale = 1 / 50000]

pdfmap_20240925_172915_sh_Map_9.46155_54.2079_432.pdf

UTM: 32 U easting 535.00 km northing 5994.00 km
UTM-Grid-width = 1000m







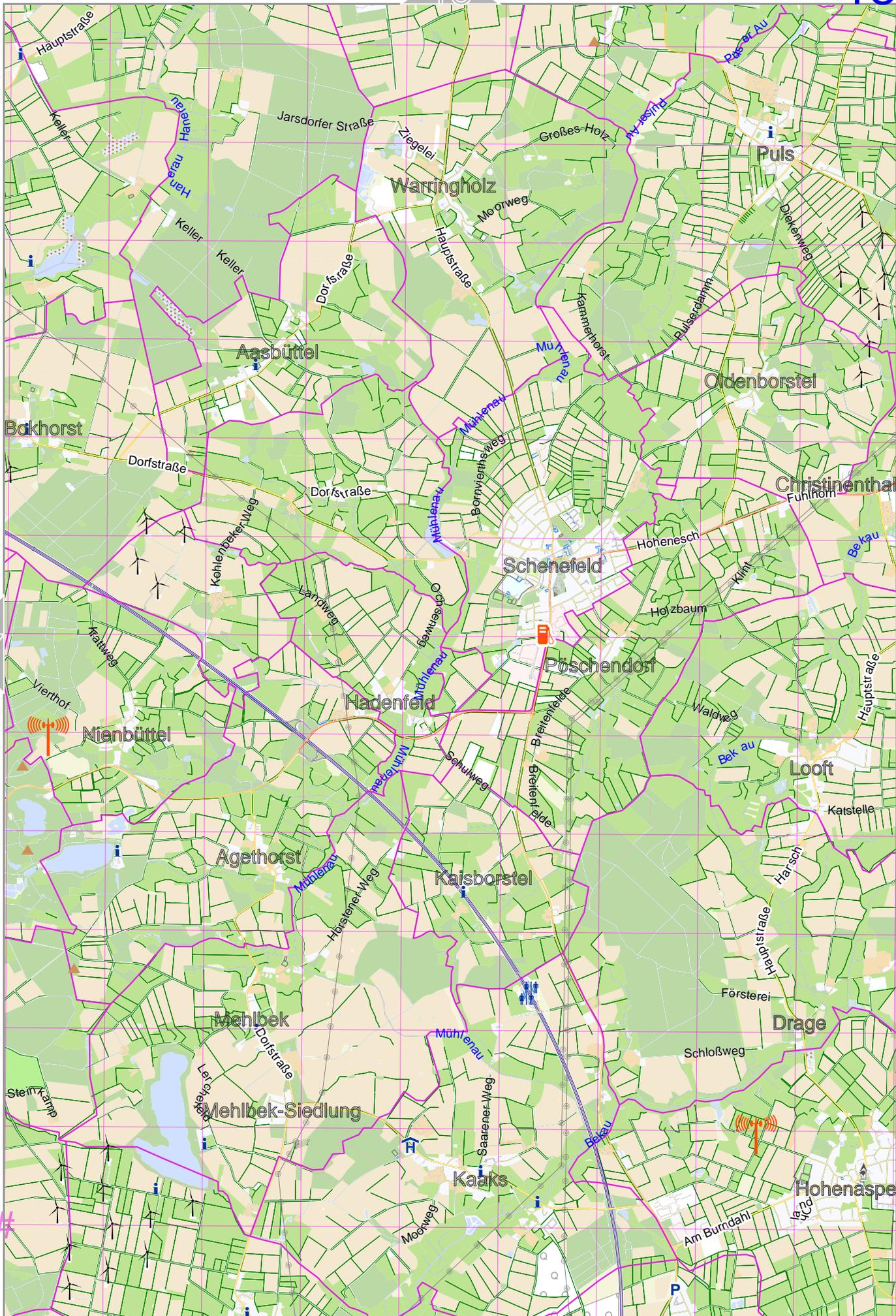
Map data © OpenStreetMap contributors

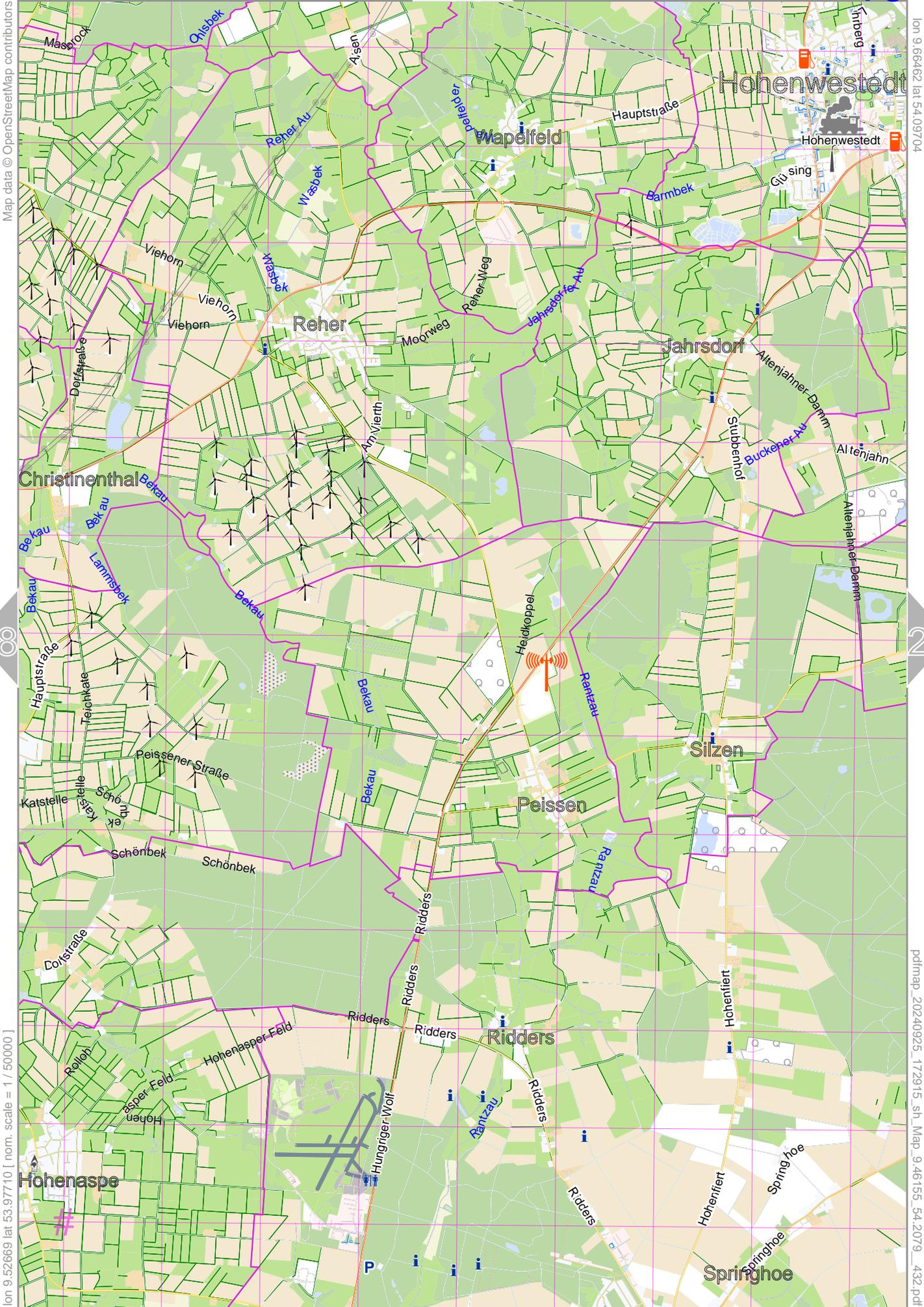
lon 9.40408 lat 54.09704

lon 9.26615 lat 53.97710 [nom. scale = 1 / 500000]

pdfmap_20240925_172915_sh_Map_9.46155_54.2079_432.pdf

UTM: 32 U easting 518.00 km northing 5982.00 km
UTM-Grid-width = 1000m





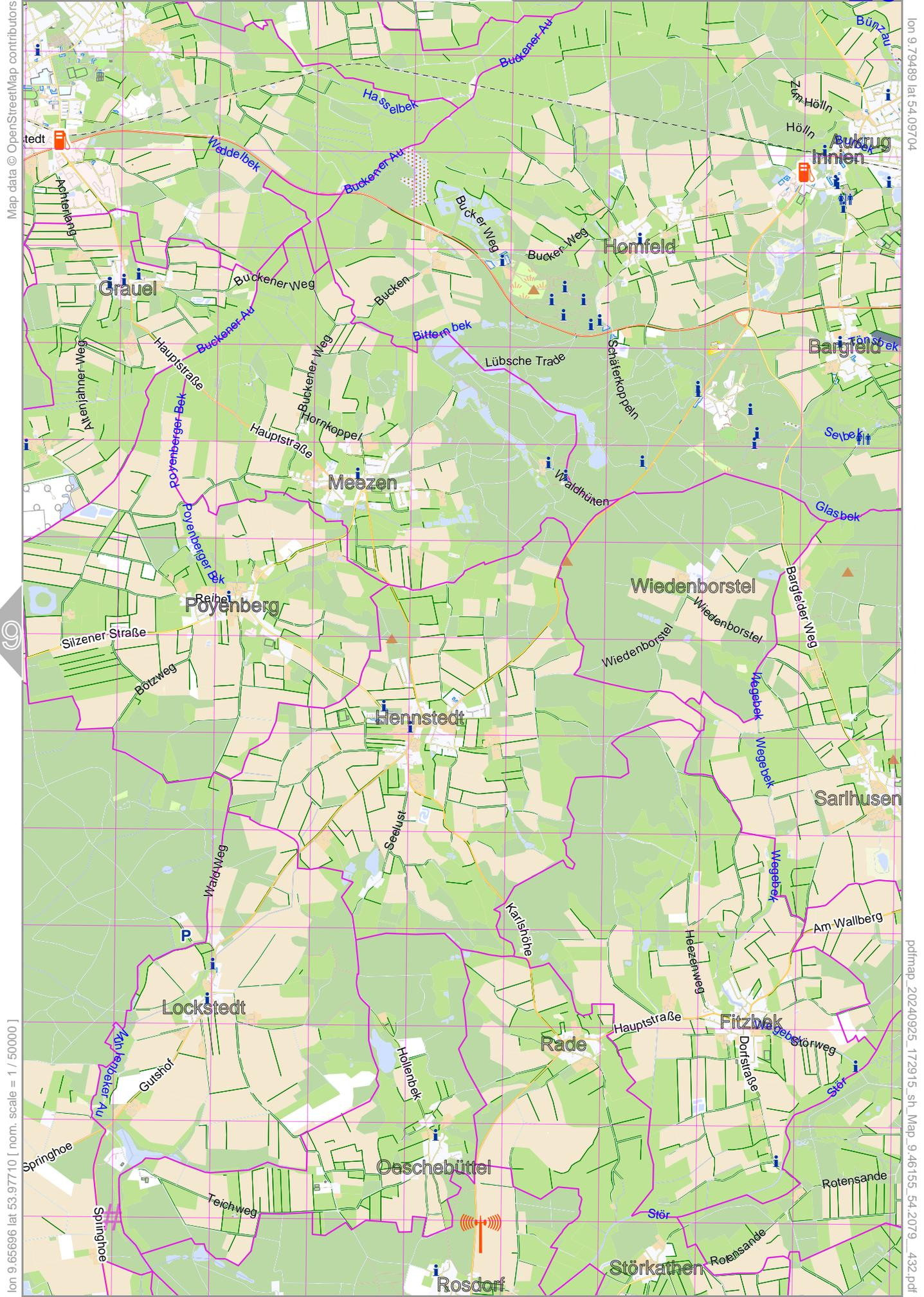
Map data © OpenStreetMap contributors

lon 9.66462 lat 54.09704

[lon 9.52669 lat 53.97710 | nom. scale = 1 / 500000]

pdfmap_20240925_172915_sh_Map_9.46155_54.2079_432.pdf

UTM: 32 U easting 535.00 km northing 5982.00 km
UTM-Grid-width = 1000m



Map data © OpenStreetMap contributors

lon 9.79489 lat 54.09704

lon 9.65696 lat 53.97710 [nom. scale = 1 / 50000]

pdfmap_20240925_172915_sh_Map_9.46155_54.2079_432.pdf

UTM: 32 U easting 544.00 km northing 5982.00 km
UTM-Grid-width = 1000m