

Map data © OpenStreetMap contributors

lon 4.32871 lat 51.96727 [nom. scale = 1 / 2000]

lon 4.33648 lat 51.97051




pdfmap_20240905_124234_Template_1_2000_4.34813_51.9624_376.pdf

UTM: 31 U easting 591.30 km northing 5758.24 km
UTM-Grid-width = 20m



Map data © OpenStreetMap contributors

lon 4.33648 lat 51.96727 [nom. scale = 1 / 2000]



2

4

lon 4.34425 lat 51.97051

pdfmap_20240905_124234_Template_1_2000_4.34813_51.9624_376.pdf

UTM: 31 U easting 591.82 km northing 5758.26 km
UTM-Grid-width = 20m





Map data © OpenStreetMap contributors

lon 4.35202 lat 51.97051

lon 4.34425 lat 51.96727 [nom. scale = 1 / 2000]

pdfmap_20240905_124234_Template_1_2000_4.34813_51.9624_376.pdf

#

UTM: 31 U easting 592.36 km northing 5758.26 km
UTM-Grid-width = 20m

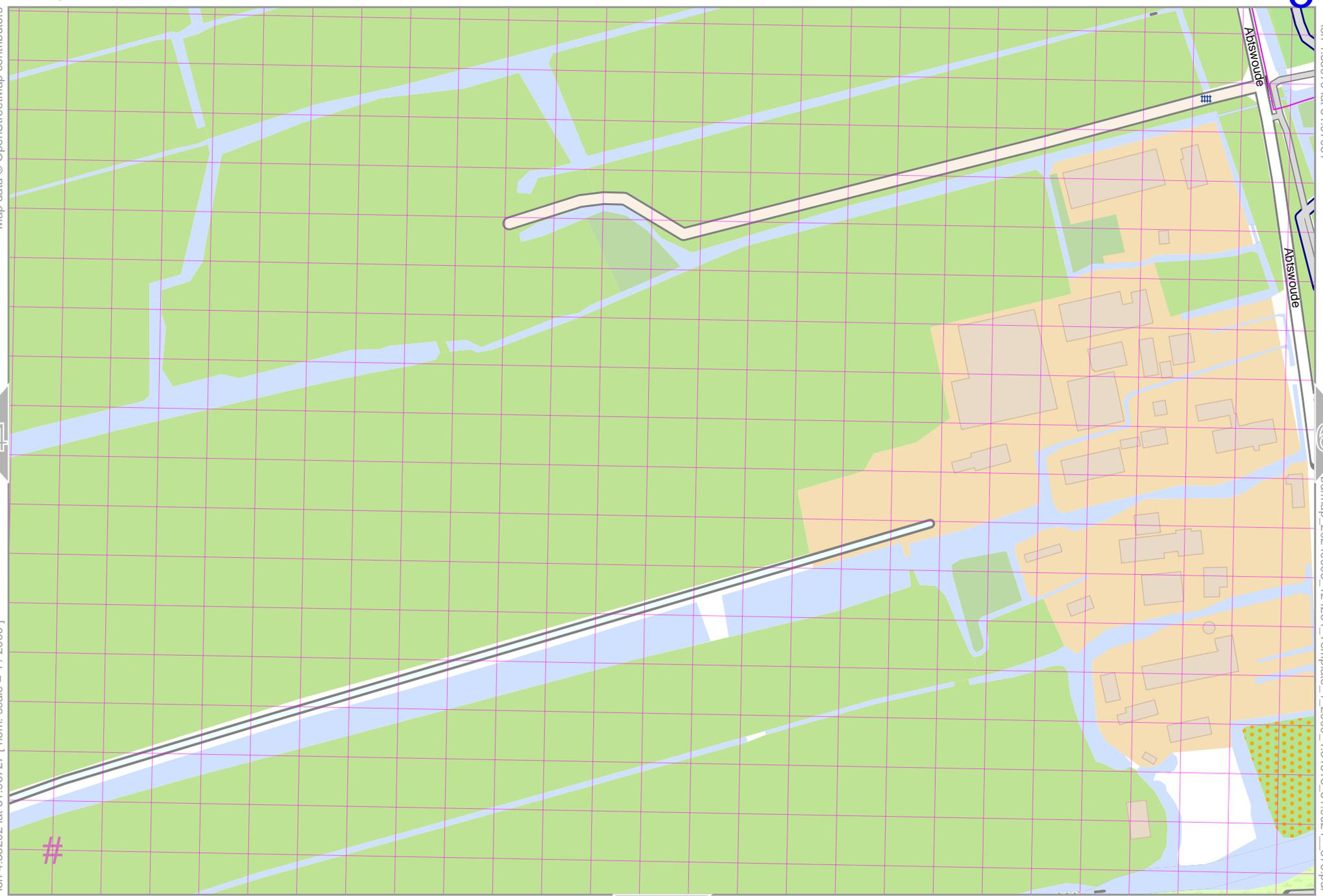
9

Template 1-2000

Map data © OpenStreetMap contributors

lon 4.35202 lat 51.96727 [nom. scale = 1 / 2000]

4



lon 4.35979 lat 51.97051

pdfmap_20240905_124234_Template_1_2000_4.34813_51.9624_376.pdf



UTM: 31 U easting 592.90 km northing 5758.28 km
UTM-Grid-width = 20m

10

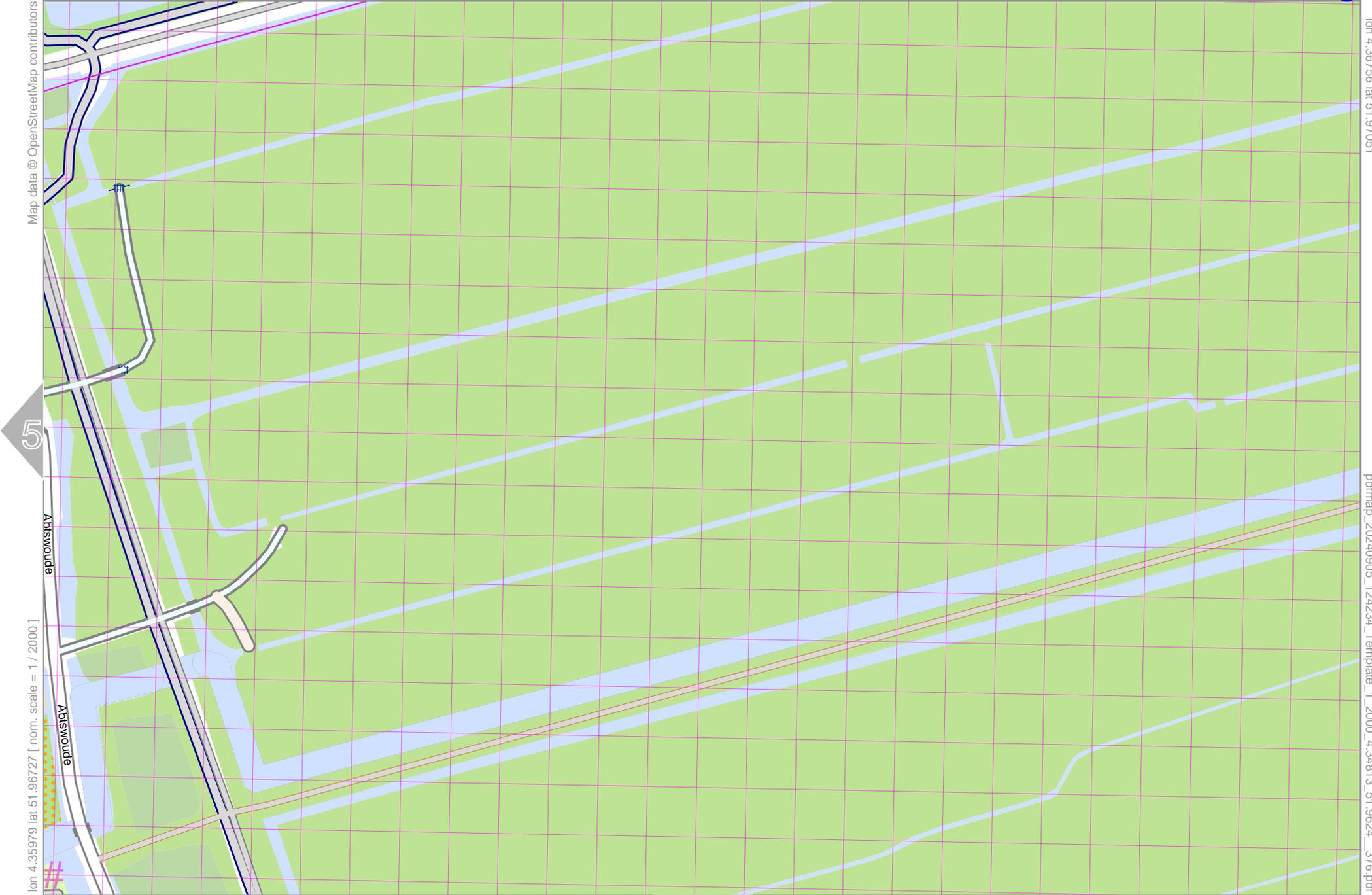
Map data © OpenStreetMap contributors


lon 4.35979 lat 51.96727 [nom. scale = 1 / 2000]

UTM: 31 U easting 593.42 km northing 5758.28 km
UTM-Grid-width = 20m

lon 4.36756 lat 51.97051

pdfmap_20240905_124234_Template_1_2000_4.34813_51.9624_376.pdf





lon 4.32871 lat 51.96404 [norm. scale = 1/2000]

lon 4.33648 lat 51.96727

pdfmap_20240905_124234_Template_1_2000_4.34813_51.9624_376.pdf

#

2

7

12

UTM: 31 U easting 591.30 km northing 5757.88 km
UTM-Grid-width = 20m

Map data © OpenStreetMap contributors

lon 4.33648 lat 51.96404 [nom. scale = 1 / 2000]

3

8

7

#

13

UTM: 31 U easting 591.84 km northing 5757.90 km
UTM-Grid-width = 20m

lon 4.34425 lat 51.96727

pdfmap_20240905_124234_Template_1_2000_4.34813_51.9624_376.pdf



Oostenwijkweg

Oostenwijkweg

Map data © OpenStreetMap contributors

lon 4.34425 lat 51.96404 [norm. scale = 1 / 2000]

UTM: 31 U easting 592.36 km northing 5757.90 km
UTM-Grid-width = 20m

4

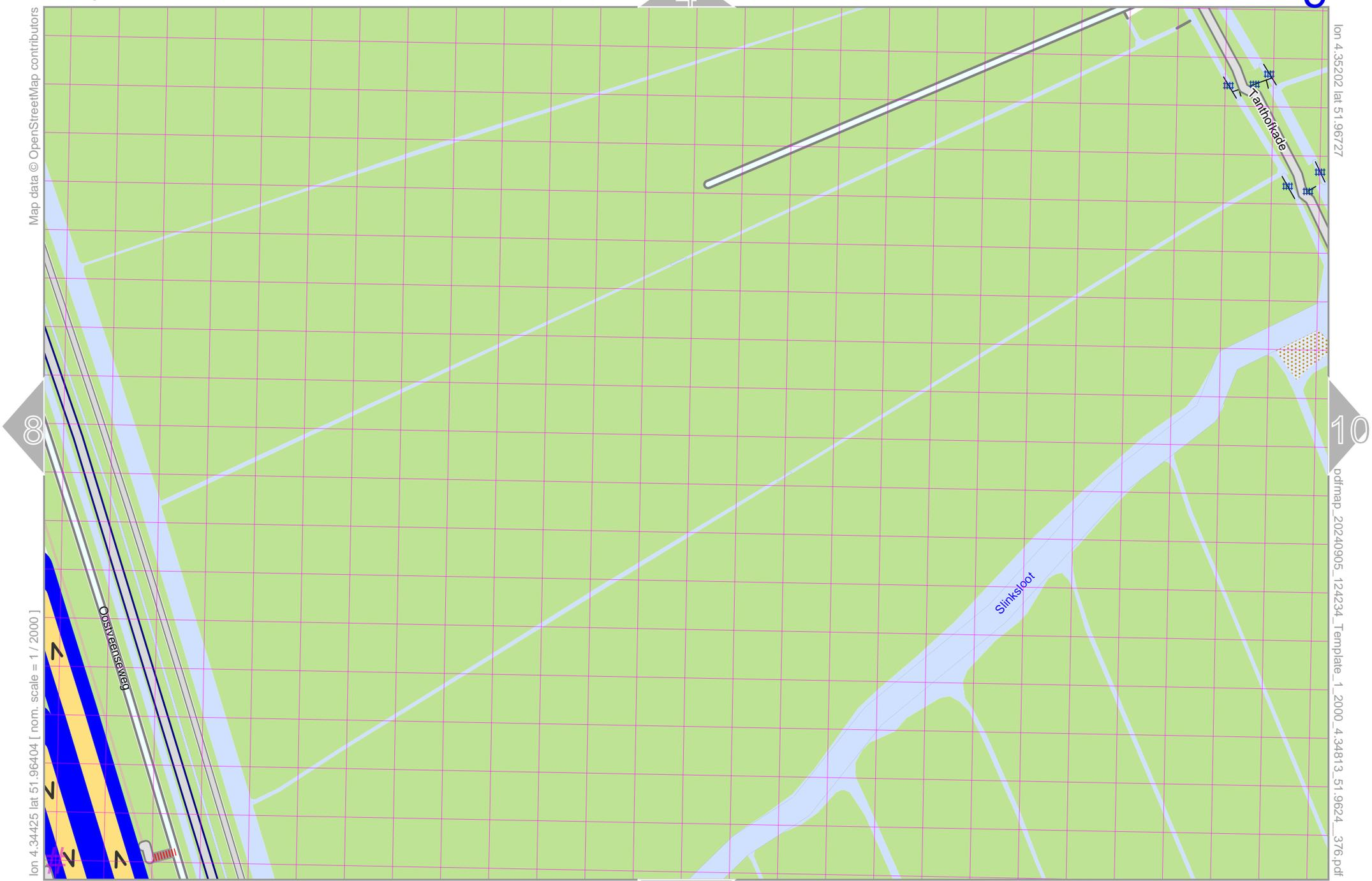
9

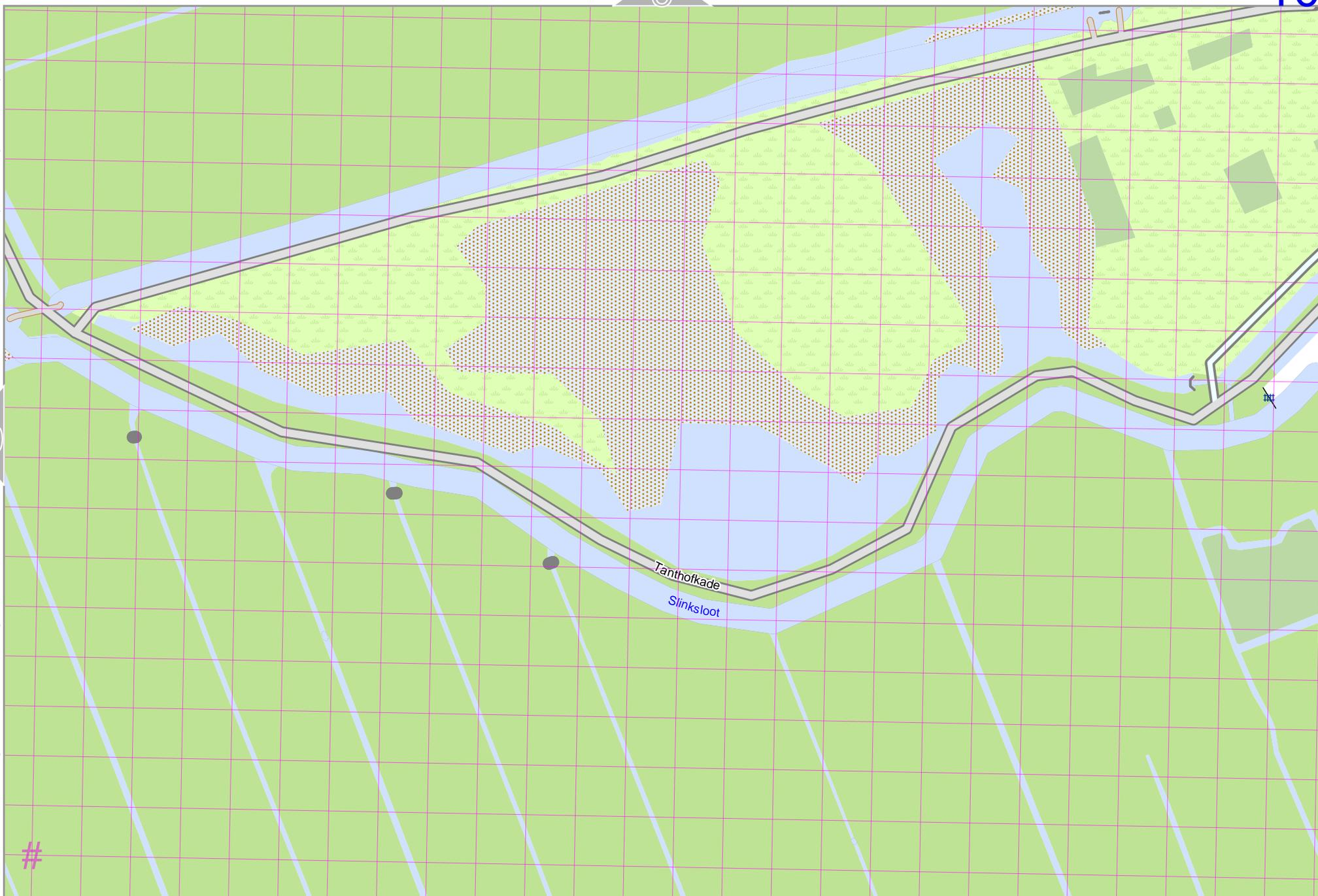
lon 4.35202 lat 51.96727

10

pdfmap_20240905_124234_Template_1_2000_4.34813_51.9624_376.pdf

14





5

10

15



Map data © OpenStreetMap contributors

lon 4.36756 lat 51.96727

pdfmap_20240905_124234_Template_1_2000_4.34813_51.9624_376.pdf

lon 4.35979 lat 51.96404 [nom. scale = 1 / 2000]

#

UTM: 31 U easting 593.44 km northing 5757.92 km
UTM-Grid-width = 20m



Map data © OpenStreetMap contributors

lon 4.32871 lat 51.96080 [nom. scale = 1 / 2000]

lon 4.33648 lat 51.96404

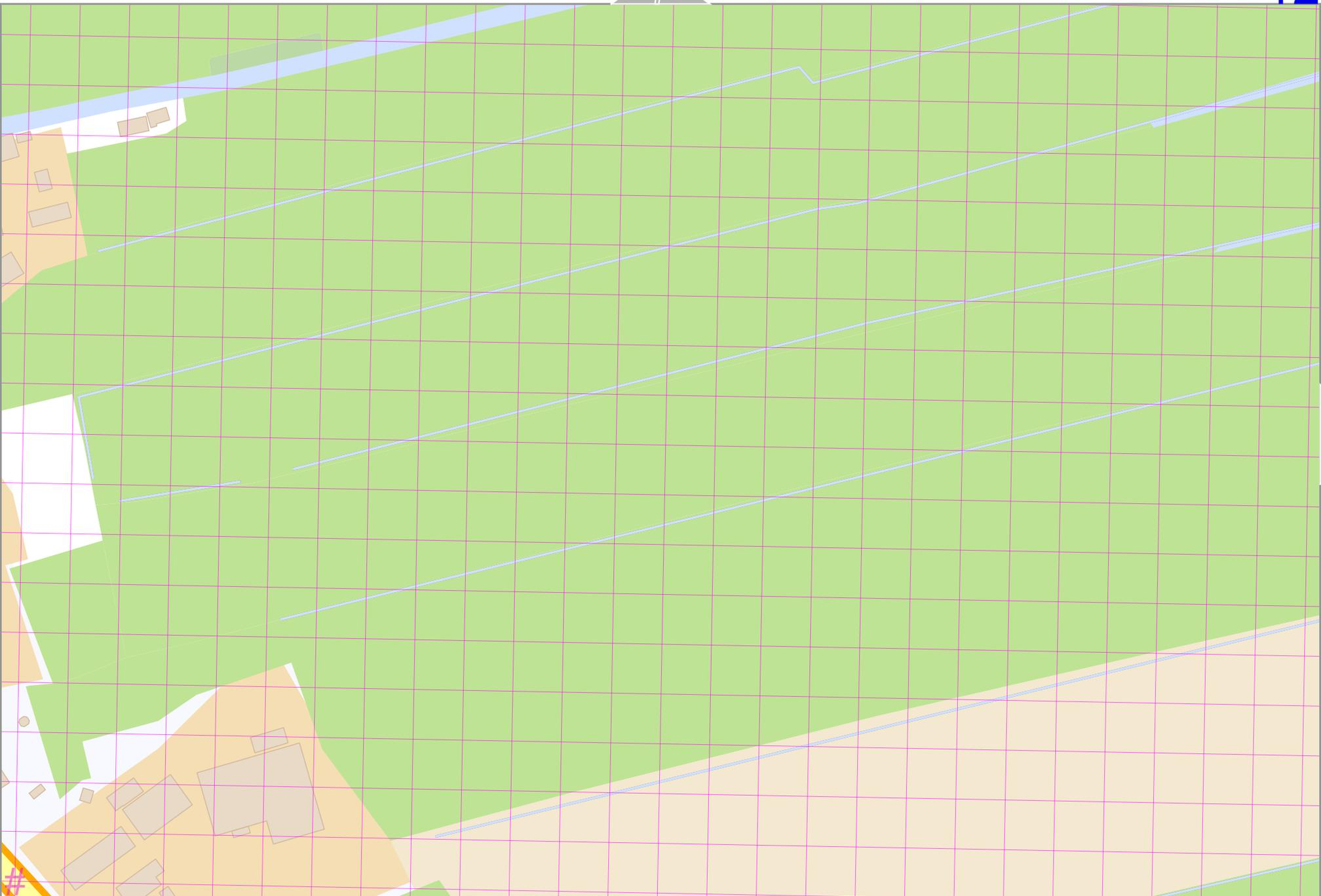
13

pdfmap_20240905_124234_Template_1_2000_4.34813_51.9624_376.pdf

7

17

UTM: 31 U easting 591.30 km northing 5757.52 km
UTM-Grid-width = 20m



8

13

Map data © OpenStreetMap contributors

lon 4.34425 lat 51.96404

12

14

lon 4.33648 lat 51.96080 [nom. scale = 1 / 2000]

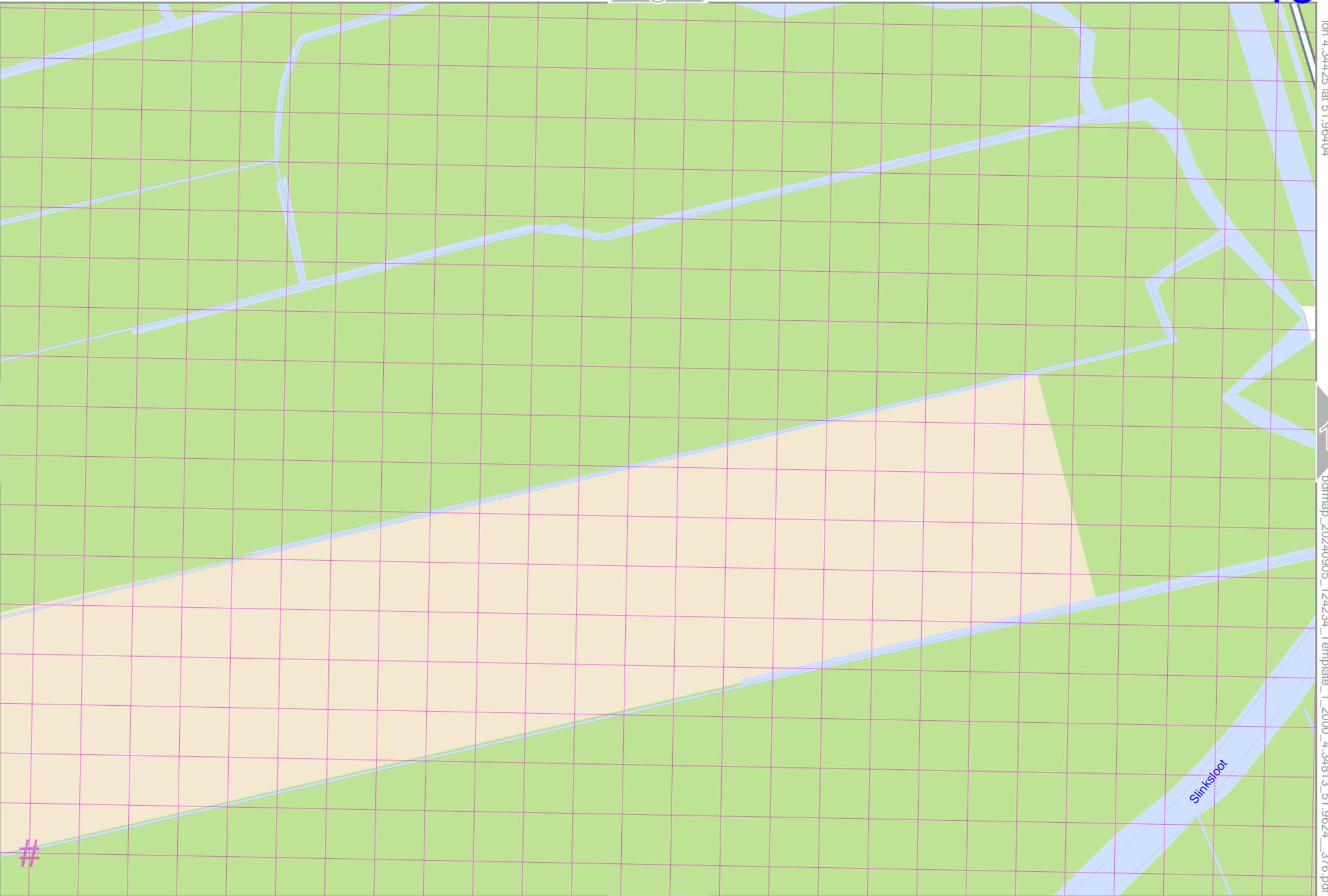
pdfmap_20240905_124234_Template_1_2000_4.34813_51.9624_376.pdf

#

Slinksboot

18

UTM: 31 U easting 591.84 km northing 5757.54 km
UTM-Grid-width = 20m



Map data © OpenStreetMap contributors

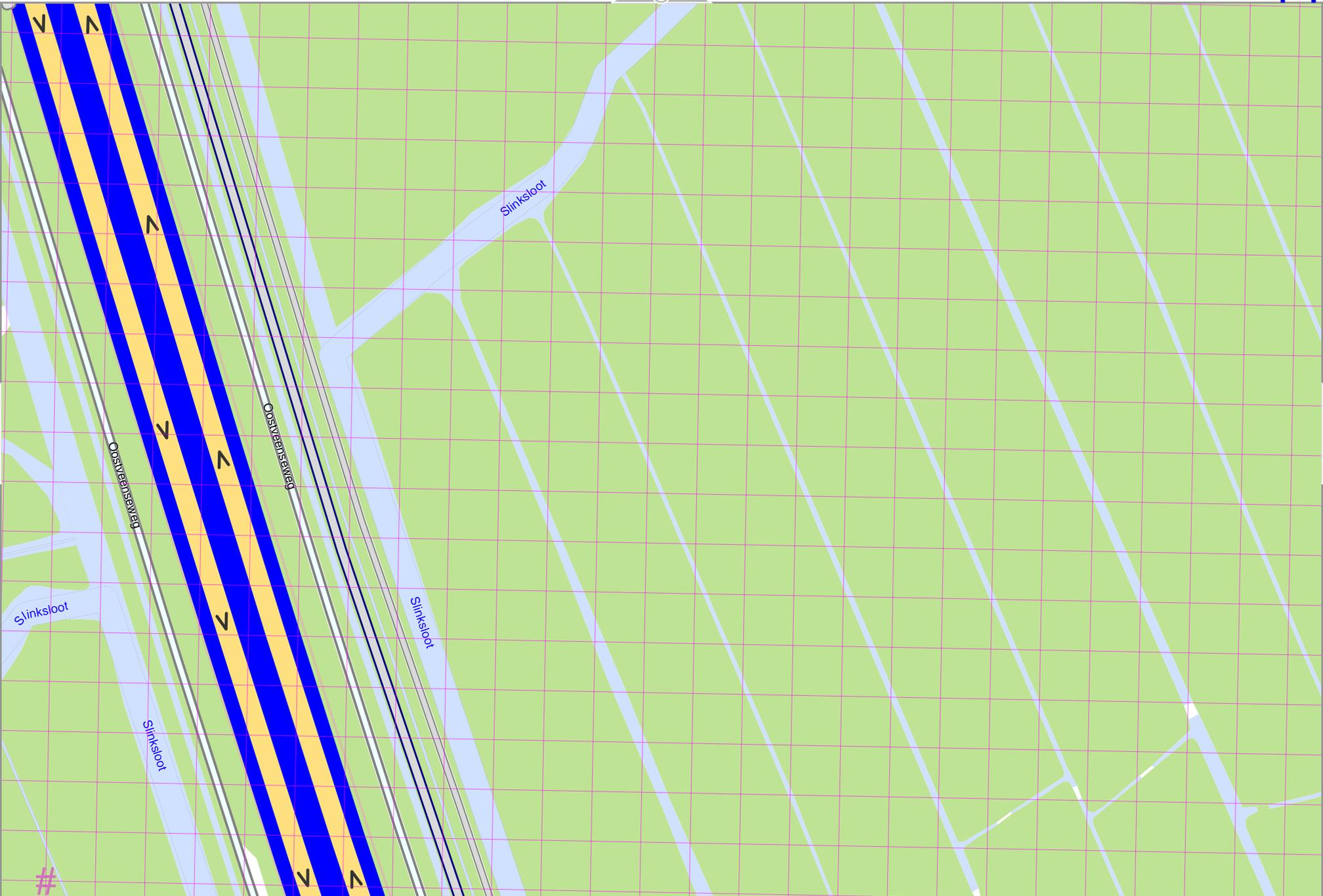
lon 4.35202 lat 51.96404

13

15

lon 4.34425 lat 51.96080 [nom. scale = 1 / 2000]

pdfmap_20240905_124234_Template_1_2000_4.34813_51.9624_376.pdf



9

19

#

UTM: 31 U easting 592.38 km northing 5757.54 km
UTM-Grid-width = 20m

10

Map data © OpenStreetMap contributors

lon 4.35979 lat 51.96404

14

16

lon 4.35202 lat 51.96080 [nom. scale = 1 / 2000]

pdfmap_20240905_124234_Template_1_2000_4.34813_51.9624_376.pdf

#

20

UTM: 31 U easting 592.90 km northing 5757.56 km
UTM-Grid-width = 20m

Map data © OpenStreetMap contributors

lon 4.36756 lat 51.96404

15

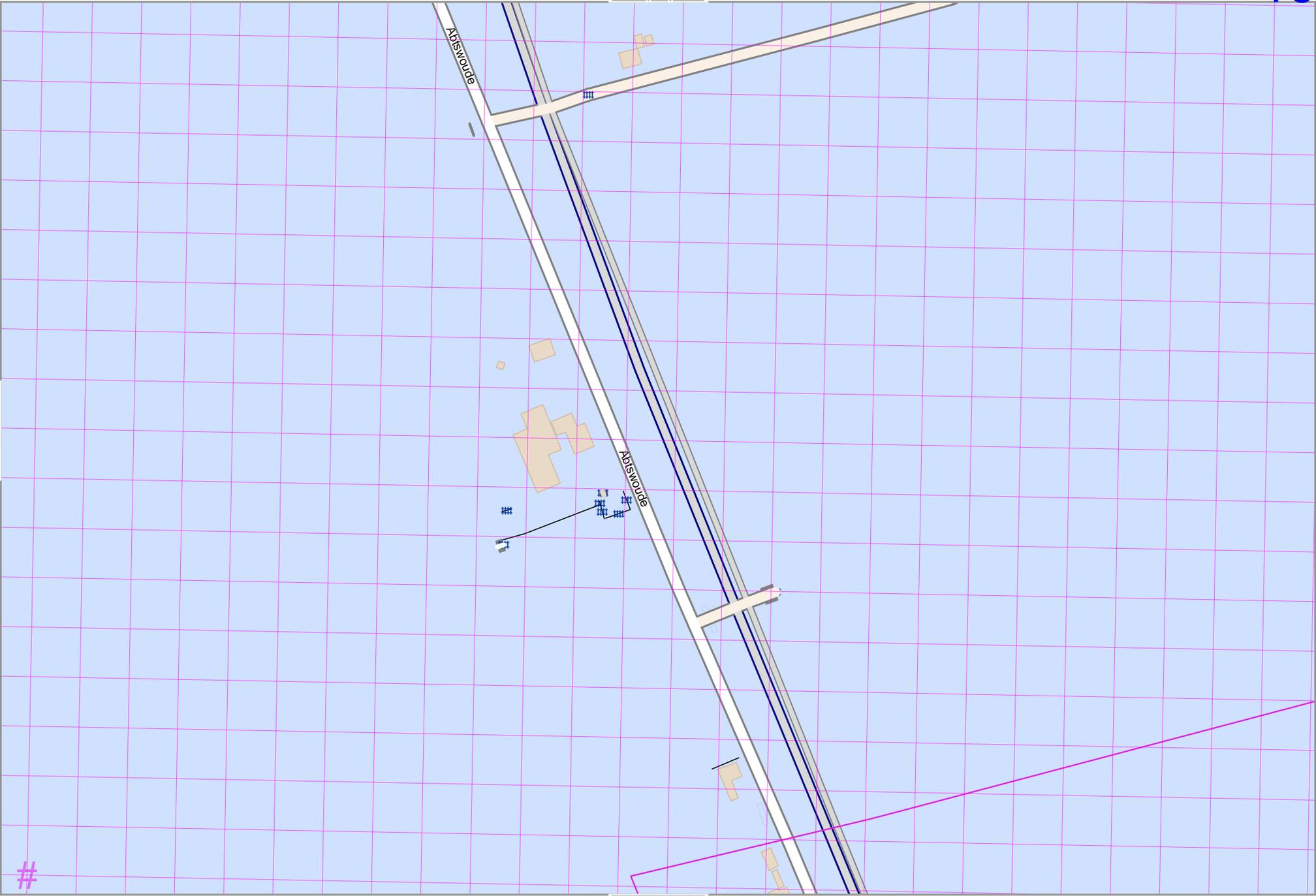
lon 4.35979 lat 51.96080 [nom. scale = 1 / 2000]

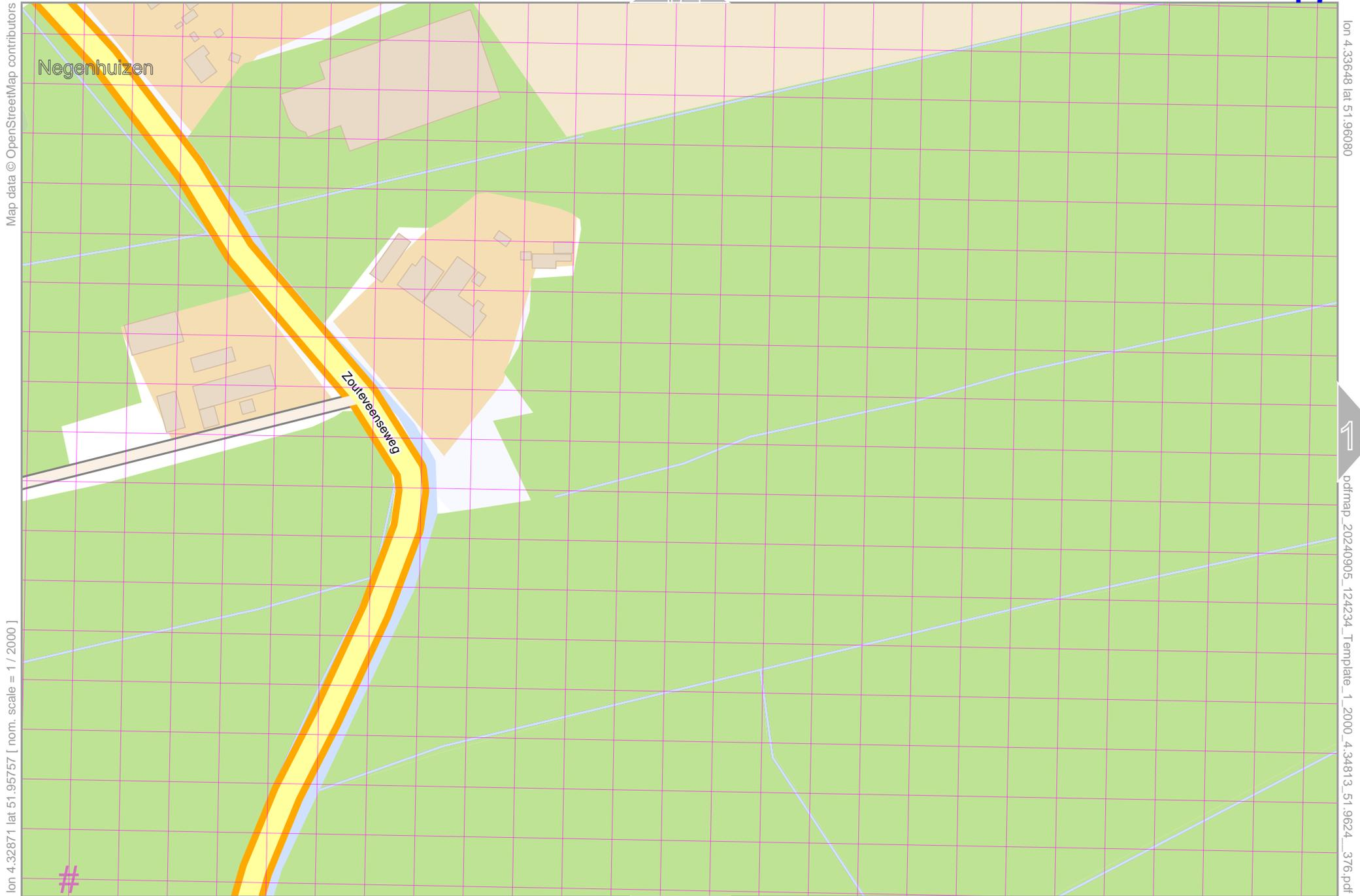
pdfmap_20240905_124234_Template_1_2000_4.34813_51.9624_376.pdf

#

UTM: 31 U easting 593.44 km northing 5757.56 km
UTM-Grid-width = 20m

21





Map data © OpenStreetMap contributors

lon 4.33648 lat 51.96080

lon 4.32871 lat 51.95757 [nom. scale = 1 / 2000]

pdfmap_20240905_124234_Template_1_2000_4.34813_51.9624_376.pdf

UTM: 31 U easting 591.32 km northing 5757.16 km
UTM-Grid-width = 20m

Map data © OpenStreetMap contributors

lon 4.34425 lat 51.96080

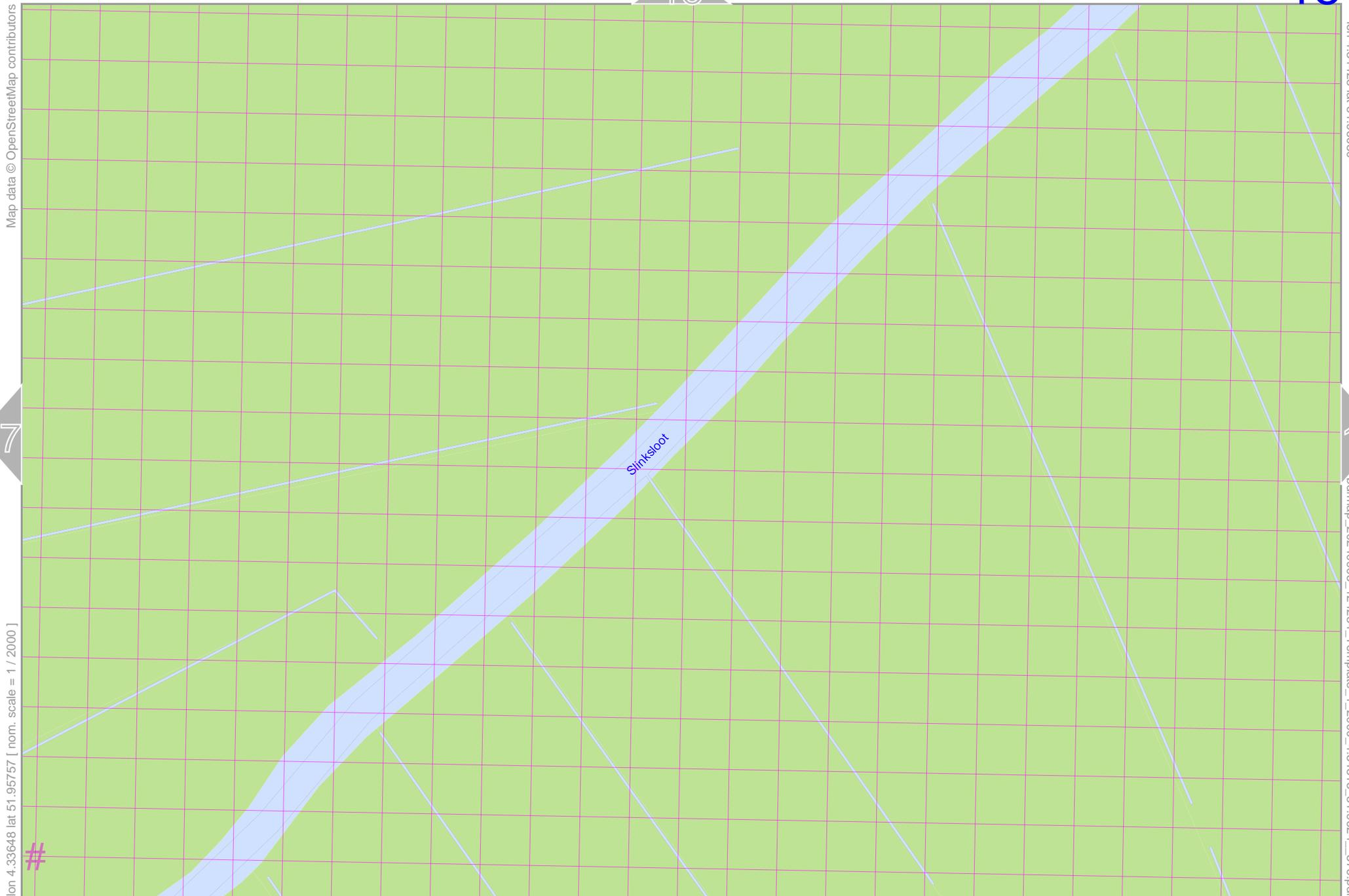
lon 4.33648 lat 51.95757 [nom. scale = 1 / 2000]

pdfmap_20240905_124234_Template_1_2000_4.34813_51.9624_376.pdf

Slinksloot

#

UTM: 31 U easting 591.84 km northing 5757.18 km
UTM-Grid-width = 20m



Map data © OpenStreetMap contributors

14

19

lon 4.35202 lat 51.96080

18

20

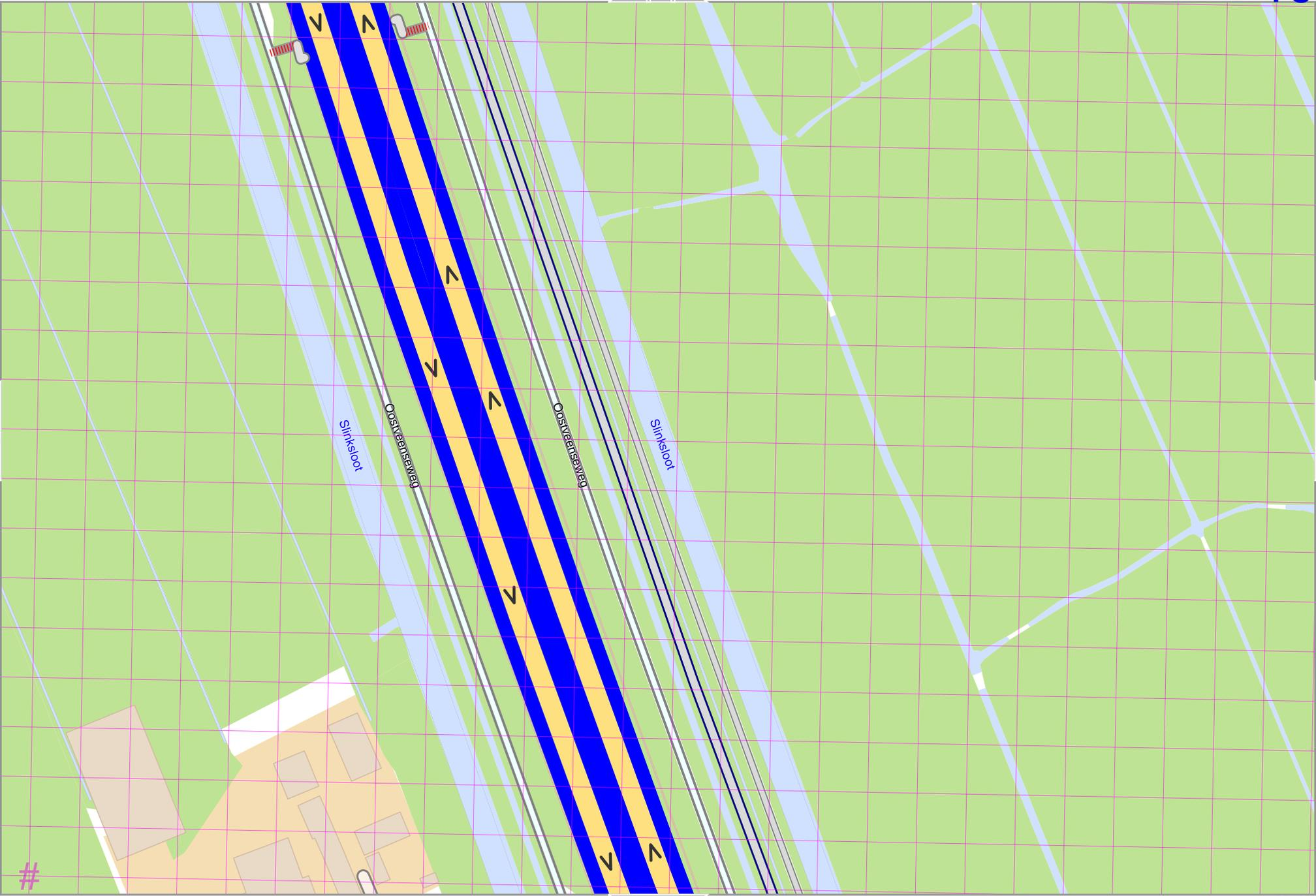
pdfmap_20240905_124234_Template_1_2000_4.34813_51.9624_376.pdf

lon 4.34425 lat 51.95757 [nom. scale = 1 / 2000]

#

24

UTM: 31 U easting 592.38 km northing 5757.18 km
UTM-Grid-width = 20m



Map data © OpenStreetMap contributors

lon 4.35979 lat 51.96080

10

21

lon 4.35202 lat 51.95757 [nom. scale = 1 / 2000]

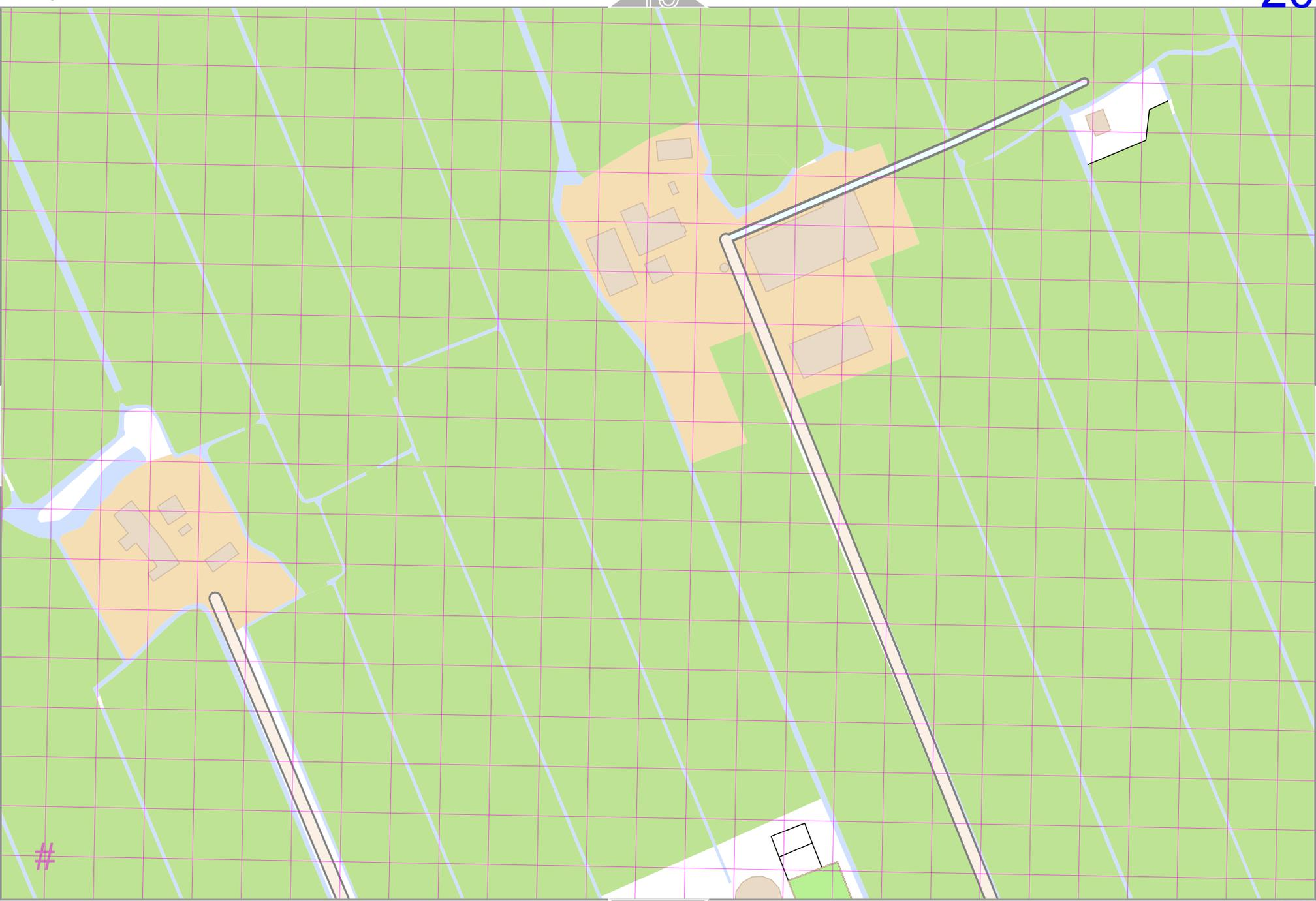
pdfmap_20240905_124234_Template_1_2000_4.34813_51.9624_376.pdf

#

15

25

UTM: 31 U easting 592.92 km northing 5757.20 km
UTM-Grid-width = 20m



16

21

Map data © OpenStreetMap contributors

lon 4.36756 lat 51.96080

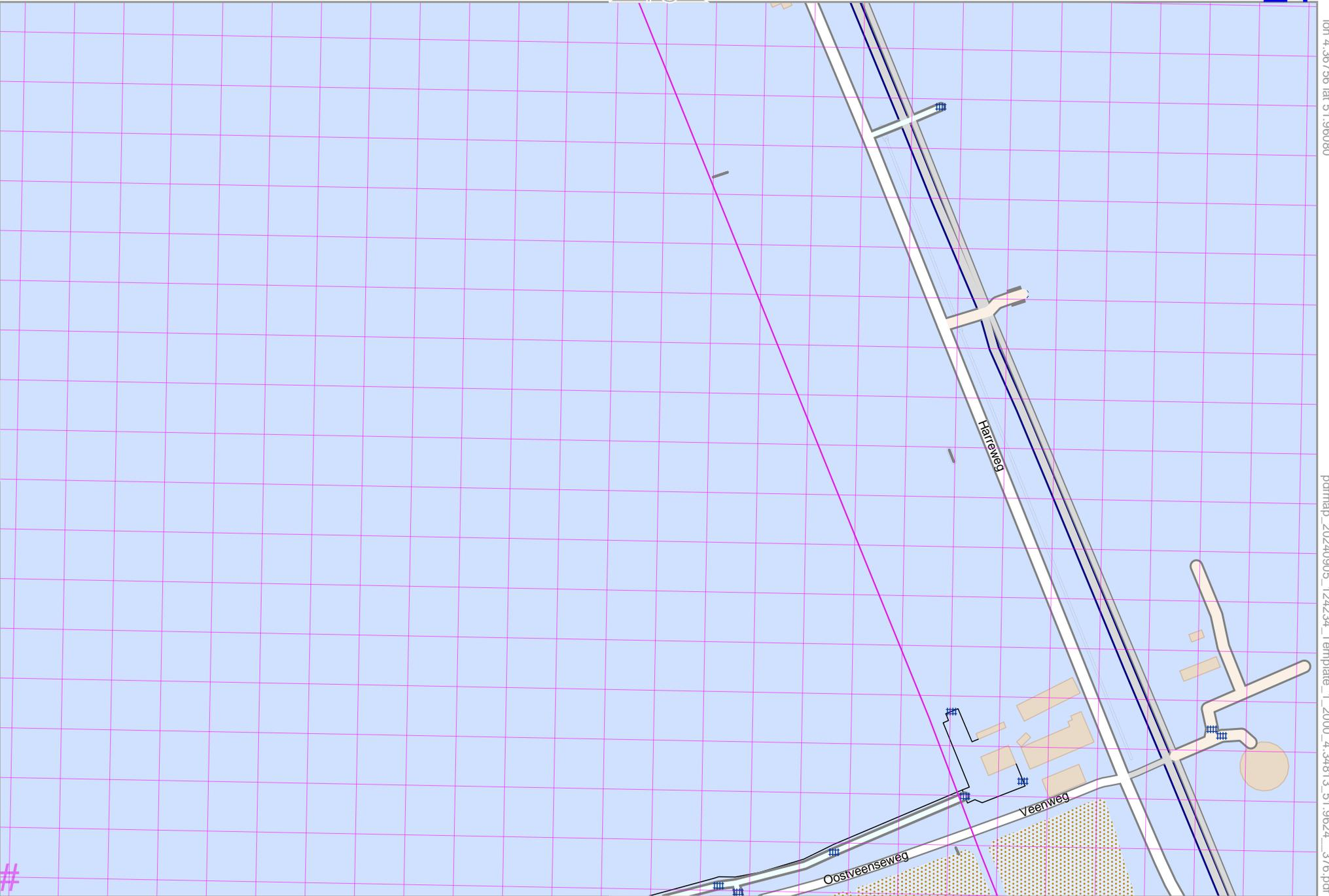
20

lon 4.35979 lat 51.95757 [nom. scale = 1 / 2000]

pdfmap_20240905_124234_Template_1_2000_4.34813_51.9624_376.pdf

26

UTM: 31 U easting 593.44 km northing 5757.20 km
UTM-Grid-width = 20m



Map data © OpenStreetMap contributors

lon 4.32871 lat 51.95433 [norm. scale = 1 / 2000]

#

UTM: 31 U easting 591.32 km northing 5756.80 km
UTM-Grid-width = 20m

lon 4.33648 lat 51.95757

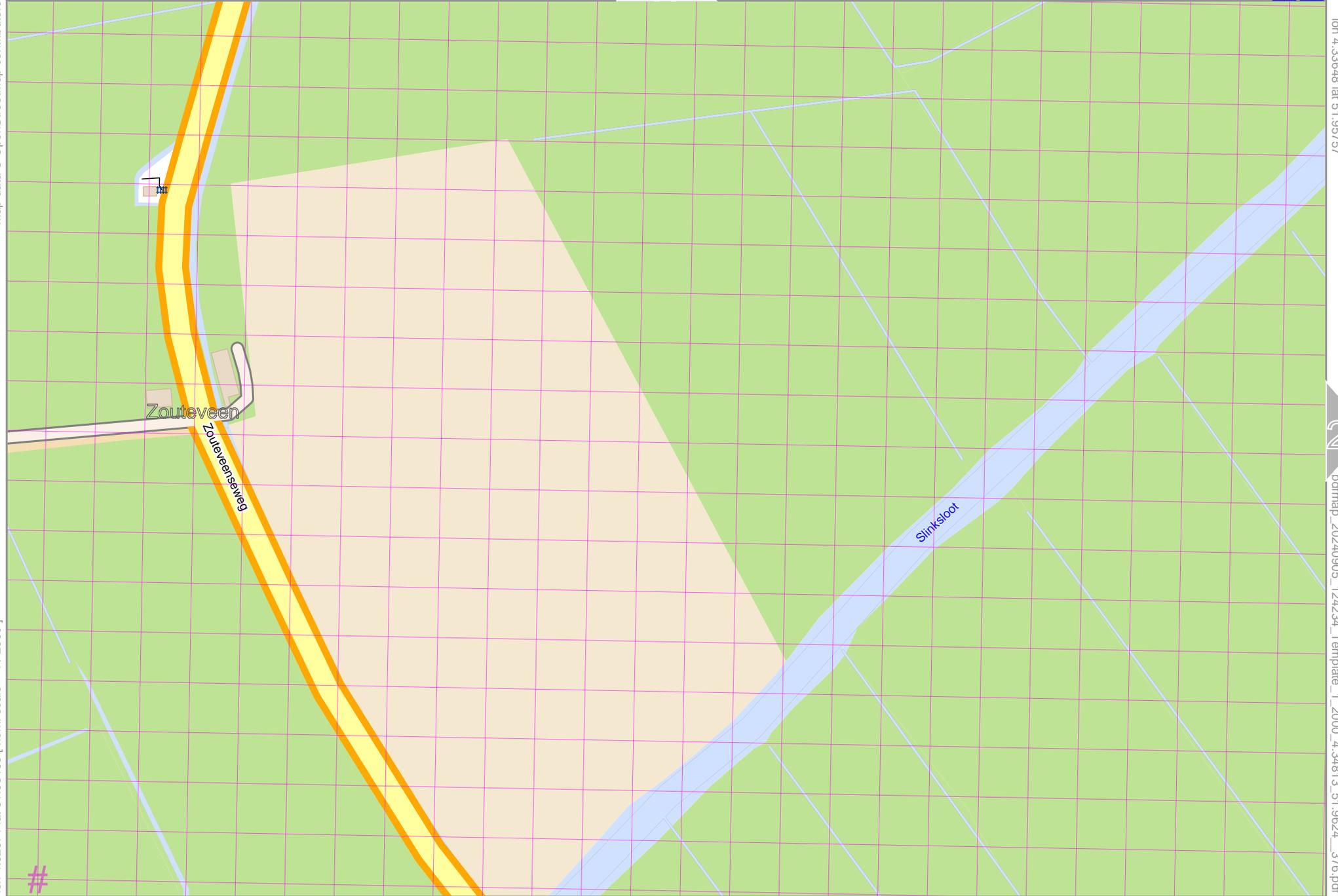
23


pdfmap_20240905_124234_Template_1_2000_4.34813_51.9624_376.pdf

Zouteveen

Zoutevensweg

Slinkeloot





Map data © OpenStreetMap contributors

lon 4.34425 lat 51.95757

22

24

lon 4.33648 lat 51.95433 [nom. scale = 1 / 2000]

pdfmap_20240905_124234_Template_1_2000_4.34813_51.9624_376.pdf

#

UTM: 31 U easting 591.86 km northing 5756.82 km
UTM-Grid-width = 20m

Map data © OpenStreetMap contributors

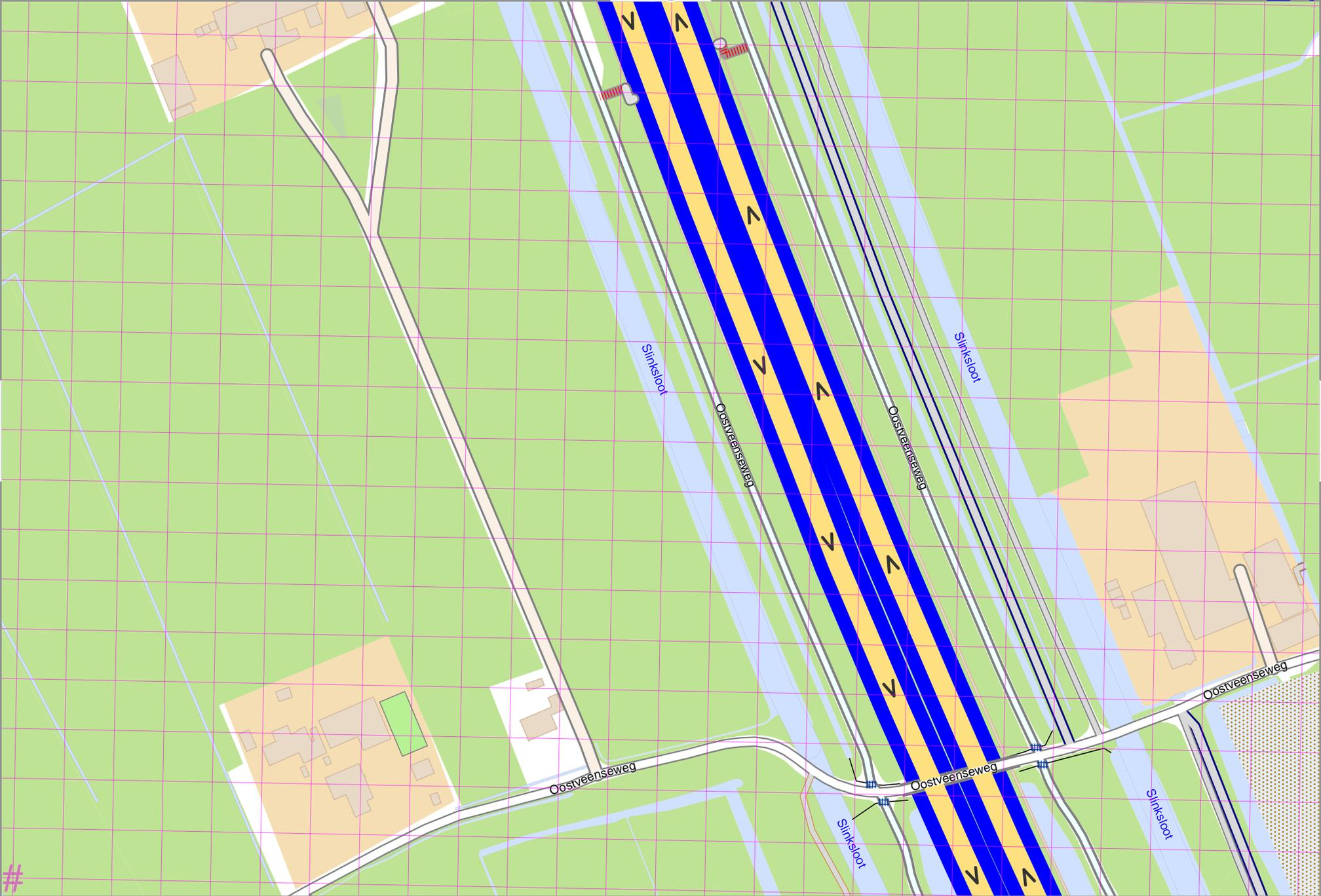
lon 4.35202 lat 51.95757

23

25

lon 4.34425 lat 51.95433 [nom. scale = 1 / 2000]

pdfmap_20240905_124234_Template_1_2000_4.34813_51.9624_376.pdf



UTM: 31 U easting 592.38 km northing 5756.82 km
UTM-Grid-width = 20m

Map data © OpenStreetMap contributors

lon 4.35979 lat 51.95757

24

26

lon 4.35202 lat 51.95433 [nom. scale = 1 / 2000]

pdfmap_20240905_124234_Template_1_2000_4.34813_51.9624_376.pdf

UTM: 31 U easting 592.92 km northing 5756.84 km
UTM-Grid-width = 20m



Map data © OpenStreetMap contributors

25

21

lon 4.35979 lat 51.95433 [nom. scale = 1 / 2000]

lon 4.36756 lat 51.95757

pdfmap_20240905_124234_Template_1_2000_4.34813_51.9624_376.pdf

Oostveenseweg

Hatreweg

Zweth

UTM: 31 U easting 593.46 km northing 5756.84 km

UTM-Grid-width = 20m

