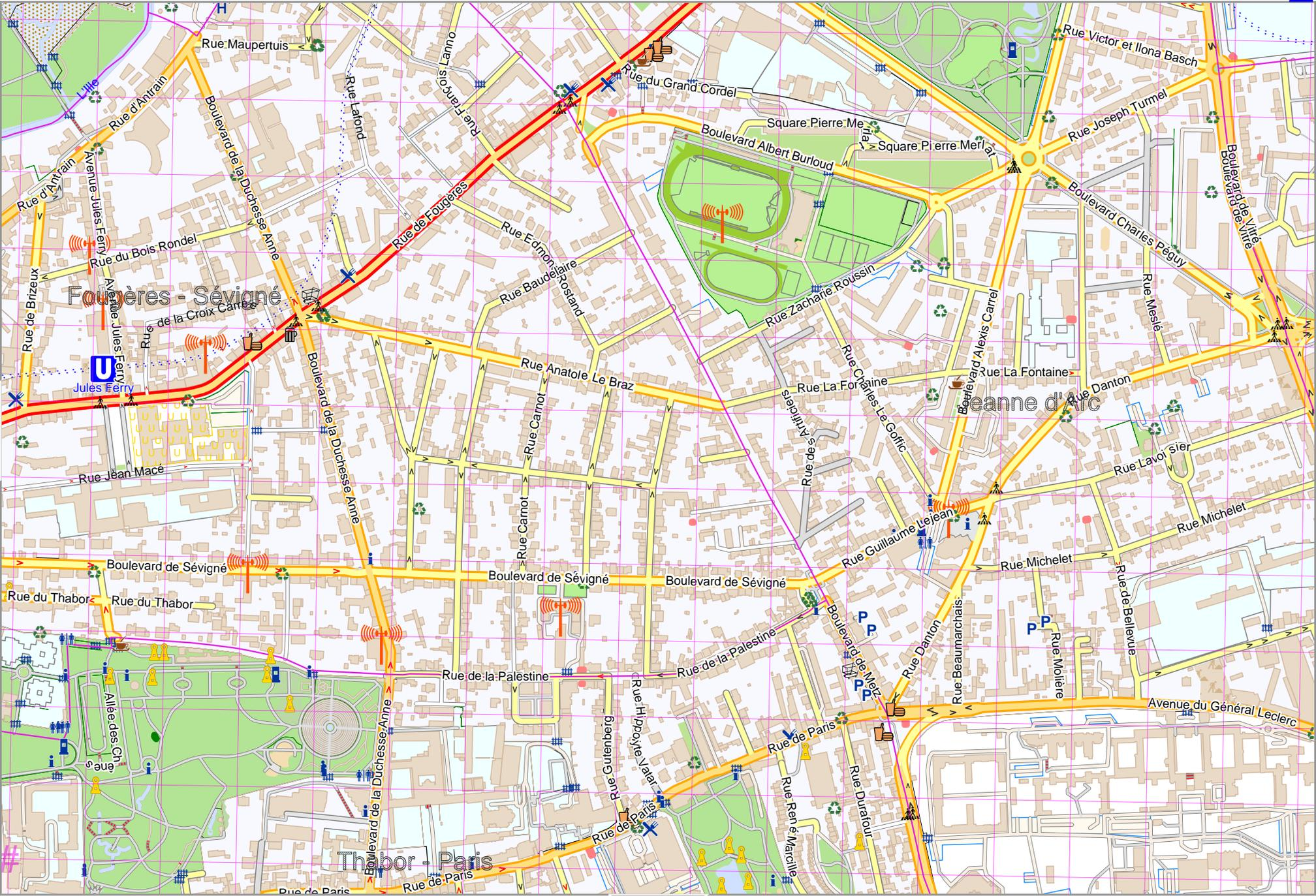




# Rennes

Map data © OpenStreetMap contributors

lon -1.67275 lat 48.11247 [ nom. scale = 1 / 6500 ]



lon -1.64945 lat 48.12299

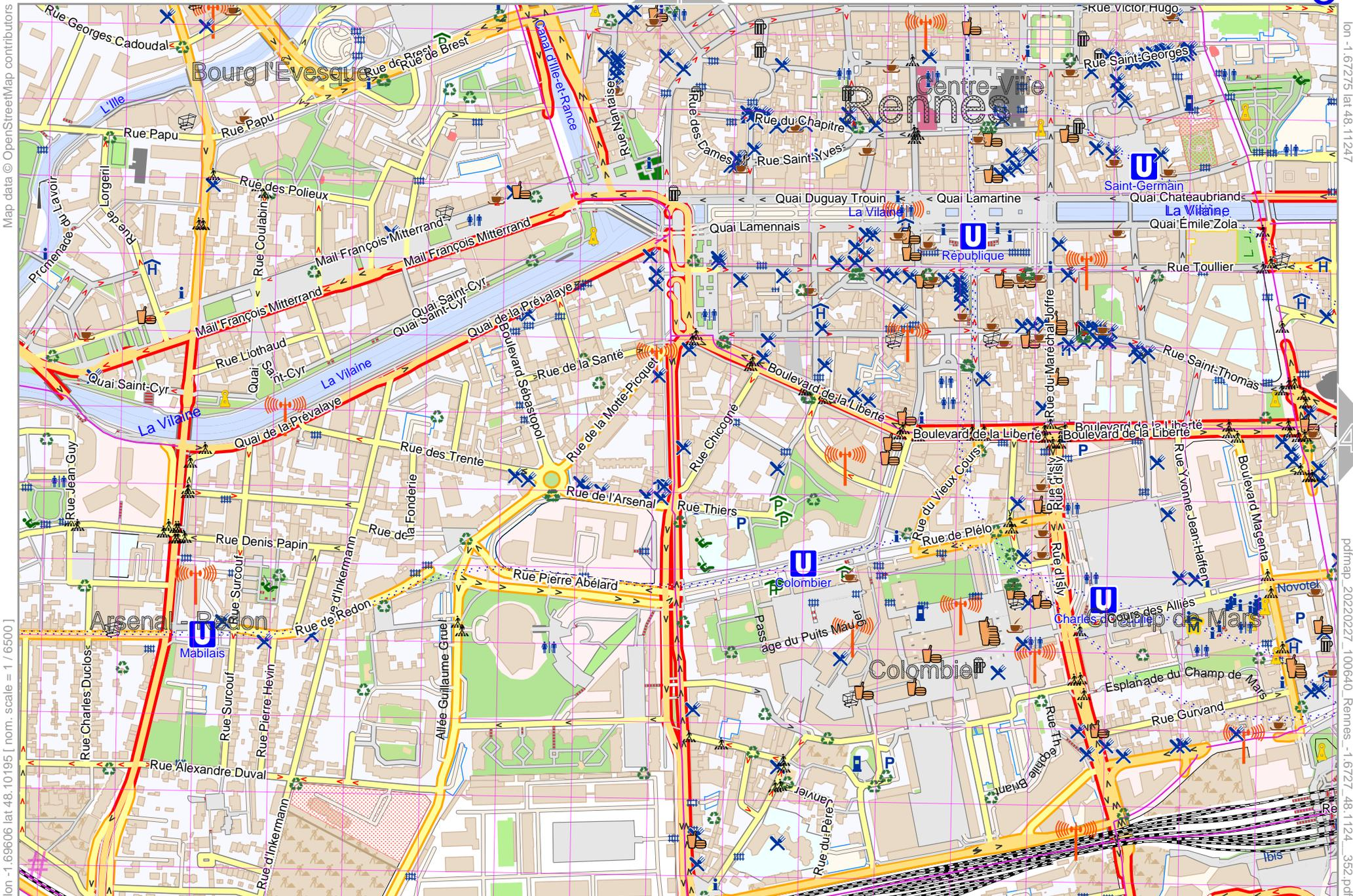
pdfmap\_20220227\_100640\_Rennes\_-1.6727\_48.1124\_352.pdf

# UTM: 30 U easting 598.80 km northing 5329.70 km

UTM-Grid-width = 100m



# Rennes



Map data © OpenStreetMap contributors

lon -1.67275 lat 48.11247

lon -1.69606 lat 48.10195 [ nom. scale = 1 / 6500 ]

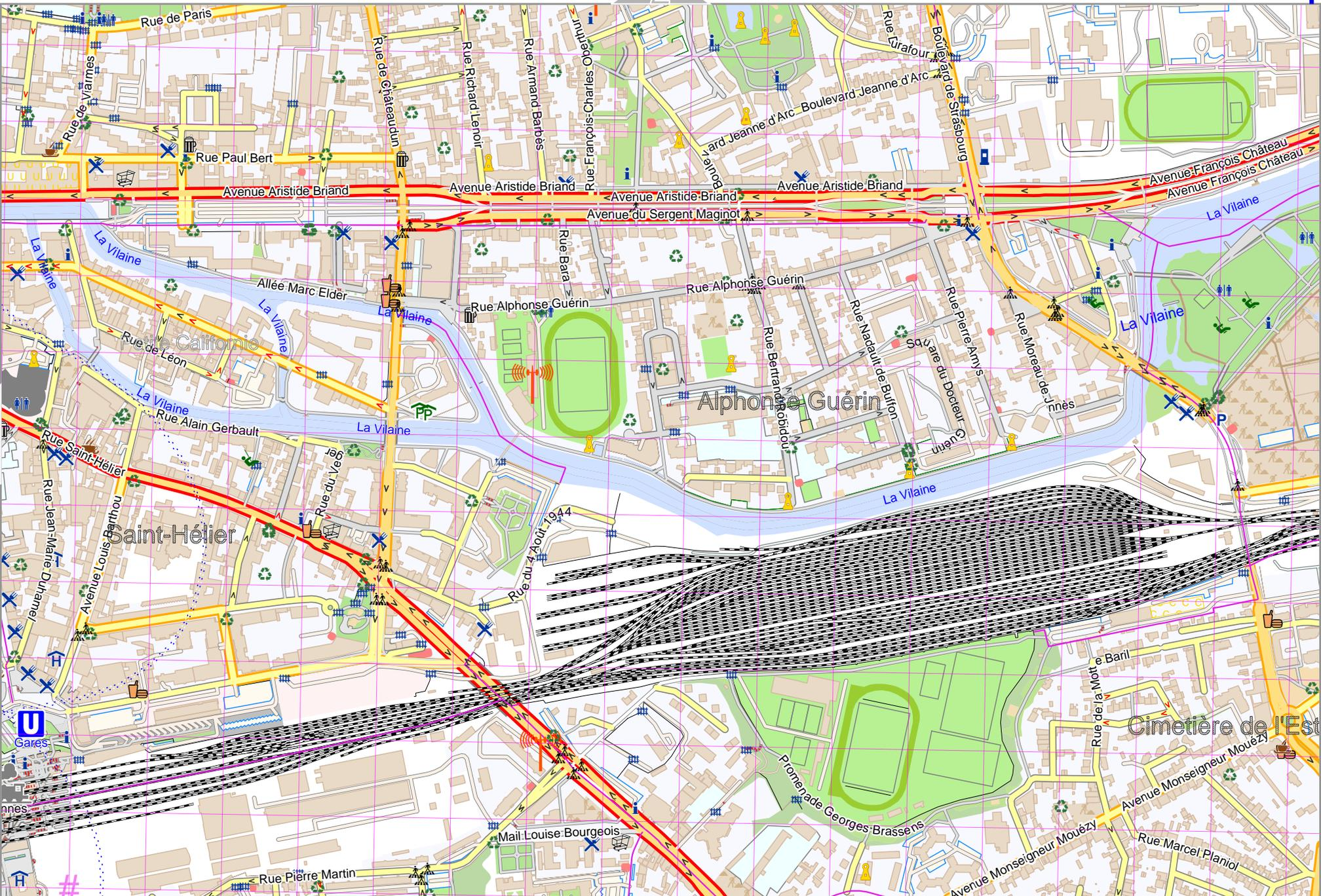
pdfmap\_20220227\_100640\_Rennes\_-1.6727\_48.1124\_352.pdf

# UTM: 30 U easting 597.10 km northing 5328.50 km  
 UTM-Grid-width = 100m

# Rennes

Map data © OpenStreetMap contributors

lon -1.67275 lat 48.10195 [ nom. scale = 1 / 6500 ]



lon -1.64945 lat 48.11247

pdfmap\_20220227\_100640\_Rennes\_-1.6727\_48.1124\_352.pdf

# UTM: 30 U easting 598.90 km northing 5328.50 km  
 UTM-Grid-width = 100m